

Kansas Corporation Commission Oil & Gas Conservation Division Form T-1 July 2014 Form must be Typed Form must be Signed All blanks must be Filled

## REQUEST FOR CHANGE OF OPERATOR TRANSFER OF INJECTION OR SURFACE PIT PERMIT

Form KSONA-1, Certification of Compliance with the Kansas Surface Owner Notification Act,
MUST be submitted with this form.

Check Applicable Boxes:	MUST be submitted with this form.
Oil Lease: No. of Oil Wells**	Effective Date of Transfer:
Gas Lease: No. of Gas Wells**	KS Dept of Revenue Lease No.:
Gas Gathering System:	
Saltwater Disposal Well - Permit No.:	
Spot Location: feet from N /	Legal Description of Lease.
Enhanced Recovery Project Permit No.:	
Entire Project: Yes No	County:
Number of Injection Wells **	
Field Name:	Production Zone(s):
** Side Two Must Be Completed.	Injection Zone(s):
Surface Pit Permit No.:  (API No. if Drill Pit, WO or Ha  Type of Pit: Emergency Burn	feet from N / S Line of Section  feet from E / W Line of Section  Settling Haul-Off Workover Drilling
Past Operator's License No.	Contact Person:
Past Operator's Name & Address:	
	Date:
Title:	
New Operator's License No.	Contact Person:
New Operator's Name & Address:	Phone:
	Oil / Gas Purchaser:
	 Date:
Title:	
	ransfer of injection authorization, surface pit permit # has beer cansas Corporation Commission. This acknowledgment of transfer pertains to Kansas Corporation rship interest in the above injection well(s) or pit permit.
is a	acknowledged as is acknowledged as
the new operator and may continue to inject fluids a	as authorized by the new operator of the above named lease containing the surface pi
Permit No.: Recommended action:	permitted by No.:
Date:	
Authorized Signature	
DISTRICT EPR	PRODUCTION UIC




1359342

## Must Be Filed For All Wells

KDOR Lease	No.:		_		
Lease Name:			* Location:		
Well No.	API No. (YR DRLD/PRE '67)	Footage from Section Line (i.e. FSL = Feet from South Line)		Type of Well (Oil/Gas/INJ/WSW)	Well Status (PROD/TA'D/Abandoned)
		Circle FSL/FNL	Circle FEL/FWL		
		FSL/FNL	FEL/FWL		_
		FSL/FNL	FEL/FWL		_
		FSL/FNL	FEL/FWL		
		FSL/FNL	FEL/FWL		
		FSL/FNL	FEL/FWL		
		FSL/FNL	FEL/FWL		
		FSL/FNL	FEL/FWL		
			FEL/FWL		
			FEL/FWL		
		FSL/FNL	FEL/FWL		
		FSL/FNL	FEL/FWL		
		FSL/FNL	FEL/FWL		_
		FSL/FNL	FEL/FWL		
		FSL/FNL	FEL/FWL		
		FSL/FNL	FEL/FWL		
		FSL/FNL	FEL/FWL		

A separate sheet may be attached if necessary

<sup>\*</sup> When transferring a unit which consists of more than one lease please file a separate side two for each lease. If a lease covers more than one section please indicate which section each well is located.



## Kansas Corporation Commission Oil & Gas Conservation Division


Form KSONA-1
July 2014
Form Must Be Typed
Form must be Signed
All blanks must be Filled

## CERTIFICATION OF COMPLIANCE WITH THE KANSAS SURFACE OWNER NOTIFICATION ACT

This form must be submitted with all Forms C-1 (Notice of Intent to Drill); CB-1 (Cathodic Protection Borehole Intent); T-1 (Request for Change of Operator Transfer of Injection or Surface Pit Permit); and CP-1 (Well Plugging Application).

Any such form submitted without an accompanying Form KSONA-1 will be returned.

Select the corresponding form being filed: C-1 (Intent) CB-1 (C	Cathodic Protection Borehole Intent) T-1 (Transfer) CP-1 (Plugging Application)		
OPERATOR: License #	Well Location:		
Name:	SecTwpS. R East West		
Address 1:	County:		
Address 2:	Lease Name: Well #:		
City:	If filing a Form T-1 for multiple wells on a lease, enter the legal description of the lease below:		
Contact Person:			
Phone: ( ) Fax: ( )			
Email Address:			
Surface Owner Information:			
Name:	When filing a Form T-1 involving multiple surface owners, attach an additional		
Address 1:	sheet listing all of the information to the left for each surface owner. Surface owner information can be found in the records of the register of deeds for the		
Address 2:	county, and in the real estate property tax records of the county treasurer.		
City: State: Zip:+			
the KCC with a plat showing the predicted locations of lease roads, tank	dic Protection Borehole Intent), you must supply the surface owners and a batteries, pipelines, and electrical lines. The locations shown on the plat in the Form C-1 plat, Form CB-1 plat, or a separate plat may be submitted.		
I certify that, pursuant to the Kansas Surface Owner Notice A owner(s) of the land upon which the subject well is or will be lo	ct (House Bill 2032), I have provided the following to the surface ocated: 1) a copy of the Form C-1, Form CB-1, Form T-1, or Form being filed is a Form C-1 or Form CB-1, the plat(s) required by this and email address.		
KCC will be required to send this information to the surface ow	cknowledge that, because I have not provided this information, the vner(s). To mitigate the additional cost of the KCC performing this of the surface owner by filling out the top section of this form and KCC, which is enclosed with this form.		
If choosing the second option, submit payment of the \$30.00 handling form and the associated Form C-1, Form CB-1, Form T-1, or Form CP-1	fee with this form. If the fee is not received with this form, the KSONA-1 will be returned.		
I hereby certify that the statements made herein are true and correct to	the best of my knowledge and belief.		
Date: Signature of Operator or Agent:	Title:		



1924 SE 84th St. • Newton, Kansas 67114-8827 (316) 799-1000 • FAX (316) 799-2728 August 2, 2017

Ms. Amy Banks - KOLAR Kansas Corporation Commission 266 N. Main St. Ste. 220 Wichita, Kansas 67202-1513

RE: Arlene #2, API: 15-163-24043-00-00, Sec. 17-9S-19W - Rooks County,

Kansas

Dear Amy:

Production Drilling, Inc. has taken over operations on the captioned well effective August 1, 2017.

Marty Patterson

President

Production Drilling, Inc.

Nicholas P. Gerstner


Vice President

Palomino Petroleum, Inc.

Sincerely,

Palomino Petroleum, Inc.

( ) i



Ms. Amy Banks - KOLAR Kansas Corporation Commission 266 N. Main St. Ste. 220 Wichita, Kansas 67202-1513

RE: Arlene #2, API: 15-163-24043-00-00, Sec. 17-9S-19W - Rooks County,

Kansas

Dear Amy:

Production Drilling, Inc. has taken over operations on the captioned well effective August 1, 2017.

Marty Patterson

President

Production Drilling, Inc.

State of Kansas County of Ellis

Before me, the undersigned, a Notary Public, within and for said County and State, on this <u>2ND</u> day of <u>August</u> 2017, appeared <u>Martin R Patterson</u>, President of <u>Production Drilling Inc.</u>, a corporation of the State of Kansas, and is personally known to me to be such officer, and to be the same person who executed as such officer the foregoing instrument of writing on behalf of said corporation, and he duly acknowledged the execution for said corporation for the uses and purposes therein set forth. IN WITNESS WHEREOF, I Have hereunto set my hand and official seal the day and year last above written.

Notary Public

-----

STATE OF VANCAC

DEBORAH K. McKUNI NOTARY PUBLIC STATE OF KANSAS My App. Exp. /0-22-/7

Nicholas P. Gerstner

Vice President

Palomino Petroleum, Inc.

Sincerely,

Palomino Petroleum, Inc.