KOLAR Document ID: 1429574

KANSAS CORPORATION COMMISSION OIL & GAS CONSERVATION DIVISION

Form T-1 July 2014 Form must be Typed Form must be Signed All blanks must be Filled

REQUEST FOR CHANGE OF OPERATOR TRANSFER OF INJECTION OR SURFACE PIT PERMIT

Form KSONA-1, Certification of Compliance with the Kansas Surface Owner Notification Act, MUST be submitted with this form.

Check Applicable Boxes:	ttea with this form.				
Oil Lease: No. of Oil Wells**	Effective Date of Transfer:				
Gas Lease: No. of Gas Wells**	KS Dept of Revenue Lease No.:				
Gas Gathering System:	Lease Name:				
Saltwater Disposal Well - Permit No.:					
Spot Location: feet from N / S Line	SecTwp R EW Legal Description of Lease:				
feet from E / W Line					
Enhanced Recovery Project Permit No.:					
Entire Project: Yes No	County:				
Number of Injection Wells **	Production Zone(s):				
Field Name:					
** Side Two Must Be Completed.	Injection Zone(s):				
Surface Pit Permit No.:	feet from N / S Line of Section				
(API No. if Drill Pit, WO or Haul)	feet from E / W Line of Section				
Type of Pit: Emergency Burn Settling	Haul-Off Workover Drilling				
Past Operator's License No.	Contact Person:				
Past Operator's Name & Address:	Phone:				
Table operator o Hamo a Address.					
	Date:				
Title:	Signature:				
New Operator's License No.	Contact Person:				
New Operator's Name & Address:	Phone:				
The special of the second seco					
	Oil / Gas Purchaser:				
	Date:				
Title:	Signature:				
Acknowledgment of Transfer: The above request for transfer of injection	authorization, surface pit permit # has been				
noted, approved and duly recorded in the records of the Kansas Corporation	Commission. This acknowledgment of transfer pertains to Kansas Corporation				
Commission records only and does not convey any ownership interest in the	above injection well(s) or pit permit.				
is acknowledged as	is acknowledged as				
the new operator and may continue to inject fluids as authorized by	the new operator of the above named lease containing the surface pit				
Permit No.: Recommended action:					
. neconinencea action.	permitted by No.:				
Data	Data				
Date: Authorized Signature	Date:				
DISTRICT EPR	PRODUCTION UIC				

KOLAR Document ID: 1429574

Side Two

Must Be Filed For All Wells

Lease Name:	No.:		* Location:		
Well No.	API No. (YR DRLD/PRE '67)	Footage from Section Line (i.e. FSL = Feet from South Line)		Type of Well (Oil/Gas/INJ/WSW)	Well Status (PROD/TA'D/Abandoned)
		Circle FSL/FNL	<i>Circle</i> FEL/FWL		
		FSL/FNL	FEL/FWL		_
		FSL/FNL	FEL/FWL		
		FSL/FNL	FEL/FWL		
		FSL/FNL	FEL/FWL		
		FSL/FNL	FEL/FWL		
		FSL/FNL	FEL/FWL		
		FSL/FNL	FEL/FWL		
		FSL/FNL	FEL/FWL		
		FSL/FNL	FEL/FWL		
		FSL/FNL	FEL/FWL		
		FSL/FNL	FEL/FWL		
		FSL/FNL	FEL/FWL		
		FSL/FNL	FEL/FWL		
		FSL/FNL	FEL/FWL		
		FSL/FNL	FEL/FWL		

A separate sheet may be attached if necessary

^{*} When transferring a unit which consists of more than one lease please file a separate side two for each lease. If a lease covers more than one section please indicate which section each well is located.

KOLAR Document ID: 1429574

Kansas Corporation Commission Oil & Gas Conservation Division

Form KSONA-1
July 2014
Form Must Be Typed
Form must be Signed
All blanks must be Filled

CERTIFICATION OF COMPLIANCE WITH THE KANSAS SURFACE OWNER NOTIFICATION ACT

This form must be submitted with all Forms C-1 (Notice of Intent to Drill); CB-1 (Cathodic Protection Borehole Intent); T-1 (Request for Change of Operator Transfer of Injection or Surface Pit Permit); and CP-1 (Well Plugging Application).

Any such form submitted without an accompanying Form KSONA-1 will be returned.

Select the corresponding form being filed: C-1 (Intent) CB-1 (C	Cathodic Protection Borehole Intent) T-1 (Transfer) CP-1 (Plugging Application)	
OPERATOR: License #	Well Location:	
Name:	SecTwpS. R East	
Address 1:	County:	
Address 2:	Lease Name: Well #:	
City:	the lease below:	
Contact Person:	the lease below.	
Phone: () Fax: ()		
Email Address:		
Surface Owner Information:		
Name:	When filing a Form T-1 involving multiple surface owners, attach an additional	
Address 1:	sheet listing all of the information to the left for each surface owner. Surface owner information can be found in the records of the register of deeds for the	
Address 2:	county, and in the real estate property tax records of the county treasurer.	
City: State: Zip:+		
	s batteries, pipelines, and electrical lines. The locations shown on the plat In the Form C-1 plat, Form CB-1 plat, or a separate plat may be submitted.	
☐ I certify that, pursuant to the Kansas Surface Owner Notice A owner(s) of the land upon which the subject well is or will be lo	act (House Bill 2032), I have provided the following to the surface ocated: 1) a copy of the Form C-1, Form CB-1, Form T-1, or Form being filed is a Form C-1 or Form CB-1, the plat(s) required by this nd email address.	
KCC will be required to send this information to the surface ow	cknowledge that, because I have not provided this information, the vner(s). To mitigate the additional cost of the KCC performing this of the surface owner by filling out the top section of this form and KCC, which is enclosed with this form.	
If choosing the second option, submit payment of the \$30.00 handling form and the associated Form C-1, Form CB-1, Form T-1, or Form CP-	fee with this form. If the fee is not received with this form, the KSONA-1 will be returned.	
I hereby certify that the statements made herein are true and correct to	the best of my knowledge and belief.	
Date: Signature of Operator or Agent:	Title:	

ASSIGNMENT OF OIL AND GAS LEASES

STATE OF KANSAS	7 ()
)ss
COUNTY OF MONTGOMERY)

KNOW ALL MEN BY THESE PRESENTS:

That the undersigned, E6 Resources, LLC, hereinafter called Assignor (whether one or more), for and in consideration of One Dollar (\$1.00), the receipt whereof is hereby acknowledged, does hereby sell, assign, transfer, and set over unto Preston Price Group, LLC (hereinafter called Assignee), all of Assignor's right, title and interest in and to the oil and gas leases described in Exhibit "A" attached hereto.

And for the same consideration, the Assignor covenants with the Assignee, its or his heirs, successors, or assigns: That the Assignor is the lawful owner of and has good title to the interest above assigned in and to said leases, estates, rights, and property, free and clear from all liens, encumbrances, or adverse claims; That said leases are valid and subsisting leases on the lands above-described, and all rentals and royalties due thereunder have been paid and all conditions necessary to keep the same in full force and effect have been duly performed.

E6 Resources, LLC

Tyler Law, Manager

COUNTY OF Hopkins

This instrument was acknowledged before me on this 4 day of <u>December</u>, by Tyler Law, as Manager of E6 Resources, LLC.

Debra N Isham

Debra N Isham

2018, by Tyler Law, as Manager of E6 Resources, LLC.

Notary Public, State of Texas My commission expires 09-22-2019

State of Kansas, Montgomery County This instrument was filed for Record on December 6, 2018 3:48 PM Recorded in Book 677 Page 385 - 387

Fee: \$55.00 201804192

Marilyn Calhoun

Marilyn Calhoun, Register of Deeds

C:\Users\Public\Documents\O&G #2\e6wilassmt.w




EXHIBIT "A"

LESSOR:

Michael L. Taylor and Judy G. Taylor, husband and wife

LESSEE:

Caney Valley Iron & Supply

DATE:

October ___, 2009

DESCRIPTION:

Lots 4' and 9, Section 18, T33S, R17E, Montgomery County, Kansas

RECORDED:

Book 587, Records, Page 450

LESSOR:

Mark and Laura Rothgeb

LESSEE:

Jordan Wilson

DATE:

May 16, 2008

DESCRIPTION:

Beginning at the Northwest corner of Section 34, Township 33 South of Range 15 East of the 6th P.M., thence South along the West line of said Section 34, 693.63 feet; thence East parallel with the North line of said Section, 314.0 feet; thence North 693.63 feet; thence West 314.0 feet to the point of beginning, EXCEPT a tract of land in the NW/4 of said Section 34 described as follows: Beginning at a point on the North line of said NW/4 of Section 34 that is N90°00'00"E. 314.00 feet from the Northwest corner of said NW/4 of Section 34, being Corner 1, marked by a 1/2" iron bar; thence S.01°24°05"E. 200.00 feet to Corner 2, marked by a 1/2" iron bar; thence N.90°00'00"W. 200.00 feet to Corner 3, marked by a 1/2" iron bar; thence North 01°24'05"W. 200.00 feet to a point on the aforementioned North line of NW/4 of Section 34 and Corner 4, marked by a 1/2" iron bar; thence N.90°00'00"E. 200.00 feet to the point of beginning and

Beginning at a point 943.0 feet South of the Northwest corner of Section 34, Township 33 of Range 15 East of the 6th P.M.; thence deflecting to the left on an angle of 95°50' from Section line to South, Easterly a distance of 787.0 feet; thence right on an angle of 68°18, 164.0 feet; thence left on an angle of 81°32', 200.0 feet; thence right on angle of 6°31', 179.5 feet to the West line of railroad right-of-way; thence North along railroad right-of-way, 871.0 feet to the North line of said Section 34; thence West 192.15 feet; thence South 300.0 feet; thence West 726.0 feet; thence South 393.63 feet; thence West 314.0 feet; thence South 249.37 feet to the point of beginning and

Beginning at a point 943.0 feet South of the Northwest corner of Section 34, Township 33 south of Range 15 East of the 6th P.M., thence deflecting to the left on an angle of 95°50' from Section line to South, Easterly a distance of 787.0 feet; thence right on an angle of 68°18', 164.0 feet; thence left on an angle of 81°32', 200 feet; thence right on an angle of 6°31', 179.5 feet to the West line of railroad right-of-way, thence South along said railroad right-of-way 443.8 feet to the South line of NW/4 of NW/4 of said Section 34; thence West 1219.7 feet to the West line of said Section 34; thence North 378.0 feet to the point of beginning

RECORDED:


Book 576, Records, Page 582

William T. Clarkson and Ruth E. Clarkson, husband and wife LESSOR:

Shallow Sands, LLC LESSEE: DATE:

October 26, 2010 SW/4 SW/4, Section 27, T33S, R15E, Montgomery County, Kansas Book 593, Records, Page 128 **DESCRIPTION:**

RECORDED:



ASSIGNMENT OF OIL AND GAS LEASES

STATE OF KANSAS)
)ss
COUNTY OF MONTGOMERY)

KNOW ALL MEN BY THESE PRESENTS:

That the undersigned, Running J Resources, LLC, hereinafter called Assignor (whether one or more), for and in consideration of One Dollar (\$1.00), the receipt whereof is hereby acknowledged, does hereby sell, assign, transfer, and set over unto Preston Price Group, LLC (hereinafter called Assignee), all of Assignor's right, title and interest in and to the oil and gas leases described in Exhibit "A" attached hereto.

And for the same consideration, the Assignor covenants with the Assignee, its or his heirs, successors, or assigns: That the Assignor is the lawful owner of and has good title to the interest above assigned in and to said leases, estates, rights, and property, free and clear from all liens, encumbrances, or adverse claims; That said leases are valid and subsisting leases on the lands above-described, and all rentals and royalties due thereunder have been paid and all conditions necessary to keep the same in full force and effect have been duly performed.

EXECUTED this (day of December 2018.

Running J Resources, LLC

Justin Morris, Manager

STATE OF 14QN(Q()) ss:

COUNTY OF BOXT ODDERY)

This instrument was acknowledged before me on this day of December 2018, by Justin Morris, as Manager of Running J Resources, LLC.

My Appointment Expires:

JOHN R. HORST

CitUsers/Public Comments Matery: Rublicass States of Kansas

My Appt. Expires 06/01/2022

Notary Public

State of Kansas, Montgomery County
This instrument was filed for
Record on December 6, 2018 3:49 PM
Recorded in Book 677 Page 388 - 390

Fee: \$55.00 201804193

Marilyn Calhoun

Marilyn Calhoun , Register of Deeds




EXHIBIT "A"

LESSOR:

Michael L. Taylor and Judy G. Taylor, husband and wife

LESSEE:

Caney Valley Iron & Supply

DATE:

October ___, 2009

DESCRIPTION: Lots 4 and 9, Section 18, T33S, R17E, Montgomery County, Kansas

RECORDED:

Book 587, Records, Page 450

LESSOR:

Mark and Laura Rothgeb

LESSEE:

Jordan Wilson

DATE:

May 16, 2008

DESCRIPTION:

Beginning at the Northwest corner of Section 34, Township 33 South of Range 15 East of the 6th P.M., thence South along the West line of said Section 34, 693.63 feet; thence East parallel with the North line of said Section, 314.0 feet; thence North 693.63 feet; thence West 314.0 feet to the point of beginning, EXCEPT a tract of land in the NW/4 of said Section 34 described as follows: Beginning at a point on the North line of said NW/4 of Section 34 that is N90°00'00"E. 314.00 feet from the Northwest corner of said NW/4 of Section 34, being Corner 1, marked by a 1/2" iron bar; thence S.01°24°05"E. 200.00 feet to Corner 2, marked by a 1/2" iron bar; thence N.90°00'00"W. 200.00 feet to Corner 3, marked by a 1/2" iron bar; thence North 01°24'05"W. 200,00 feet to a point on the aforementioned North line of NW/4 of Section 34 and Corner 4, marked by a 1/2" iron bar; thence N.90°00'00"E. 200.00 feet to the point of beginning and.

Beginning at a point 943.0 feet South of the Northwest corner of Section 34, Township 33 of Range 15 East of the 6th P.M.; thence deflecting to the left on an angle of 95°50' from Section line to South, Easterly a distance of 787.0 feet; thence right on an angle of 68°18, 164.0 feet; thence left on an angle of 81°32', 200.0 feet; thence right on angle of 6°31', 179.5 feet to the West line of railroad right-of-way; thence North along railroad right-of-way, 871.0 feet to the North line of said Section 34; thence West 192.15 feet; thence South 300.0 feet; thence West 726.0 feet; thence South 393.63 feet; thence West 314.0 feet; thence South 249.37 feet to the point of beginning and

Beginning at a point 943.0 feet South of the Northwest corner of Section 34, Township 33 south of Range 15 East of the 6th P.M., thence deflecting to the left on an angle of 95°50' from Section line to South, Easterly a distance of 787.0 feet; thence right on an angle of 68°18', 164.0 feet; thence left on an angle of 81°32', 200 feet; thence right on an angle of 6°31', 179.5 feet to the West line of railroad right-of-way, thence South along said railroad right-of-way 443.8 feet to the South line of NW/4 of NW/4 of said Section 34; thence West 1219.7 feet to the West line of said Section 34; thence North 378.0 feet to the point of beginning

RECORDED:

Book 576, Records, Page 582

LESSOR: William T. Clarkson and Ruth E. Clarkson, husband and wife

LESSEE: Shallow Sands, LLC DATE: October 26, 2010

DESCRIPTION: SW/4 SW/4, Section 27, T33S, R15E, Montgomery County, Kansas

RECORDED: Book 593, Records, Page 128 >



Preston Price Group LLC

This document is to certify that DWARF Oil Company is the Operator for The Preston Price Group LLC which owns the Clarkson 41 and Rothgeb leases as well as the Taylor Master lease in Montgomery County Kansas!

Thanks, Jordan Wilson