KOLAR Document ID: 1450582

KANSAS CORPORATION COMMISSION OIL & GAS CONSERVATION DIVISION

Form T-1 July 2014 Form must be Typed Form must be Signed All blanks must be Filled

REQUEST FOR CHANGE OF OPERATOR TRANSFER OF INJECTION OR SURFACE PIT PERMIT

Form KSONA-1, Certification of Compliance with the Kansas Surface Owner Notification Act, MUST be submitted with this form.

Check Applicable Boxes: MUST be subm	itted with this form.				
Oil Lease: No. of Oil Wells**	Effective Date of Transfer:				
Gas Lease: No. of Gas Wells**	KS Dept of Revenue Lease No.:				
Gas Gathering System:					
Saltwater Disposal Well - Permit No.:	Lease Name:				
Spot Location: feet from N / S Line feet from E / W Line	SecTwp R EW Legal Description of Lease:				
Enhanced Recovery Project Permit No.:					
Entire Project: Yes No	County:				
Number of Injection Wells **					
Field Name:	Production Zone(s):				
** Side Two Must Be Completed.	Injection Zone(s):				
200000000000000000000000000000000000000					
Surface Pit Permit No.:	feet from N / S Line of Section				
(API No. if Drill Pit, WO or Haul)	feet from E / W Line of Section				
Type of Pit: Emergency Burn Settling	Haul-Off Workover Drilling				
Pact Operator's License No.	Contact Paragr				
Past Operator's License No.	Contact Person:				
Past Operator's Name & Address:	Phone:				
	Date:				
Title:	Signature:				
New Operator's License No.	Contact Person:				
New Operator's Name & Address:	Phone:				
	Oil / Gas Purchaser:				
	Date:				
Title:	Signature:				
Acknowledgment of Transfer: The above request for transfer of injection	n authorization, surface pit permit # has been				
noted, approved and duly recorded in the records of the Kansas Corporation	n Commission. This acknowledgment of transfer pertains to Kansas Corporation				
Commission records only and does not convey any ownership interest in the	above injection well(s) or pit permit.				
is acknowledged as	is acknowledged as				
the new operator and may continue to inject fluids as authorized by	the new operator of the above named lease containing the surface pit				
Permit No.: Recommended action:	permitted by No.:				
Date: Authorized Signature	Date:				
DISTRICT EPR	PRODUCTION UIC				
DISTRICT EFF	THOUSE HON				

KOLAR Document ID: 1450582

Side Two

Must Be Filed For All Wells

* Lease Name: .			* Location:			
Well No.	API No. (YR DRLD/PRE '67)	Footage from Secti (i.e. FSL = Feet from S	on Line	Type of Well (Oil/Gas/INJ/WSW)	Well Status (PROD/TA'D/Abandoned)	
		Circle FSL/FNL	<i>Circle</i> FEL/FWL			
		FSL/FNL	FEL/FWL			
		FSL/FNL	FEL/FWL			
		FSL/FNL	FEL/FWL			
		FSL/FNL	FEL/FWL			
		FSL/FNL	FEL/FWL			
		FSL/FNL	FEL/FWL		- ·	
		FSL/FNL	FEL/FWL			
		FSL/FNL	FEL/FWL			
		FSL/FNL	FEL/FWL			
		FSL/FNL	FEL/FWL			
		FSL/FNL	FEL/FWL			
		FSL/FNL	FEL/FWL			
		FSL/FNL	FEL/FWL			
		FSL/FNL	FEL/FWL			
		FSL/FNL	FEL/FWL			
		FSL/FNL	FEL/FWL			
			FEL/FWL			
		FSL/FNL	FEL/FWL			

A separate sheet may be attached if necessary

^{*} When transferring a unit which consists of more than one lease please file a separate side two for each lease. If a lease covers more than one section please indicate which section each well is located.

KOLAR Document ID: 1450582

Kansas Corporation Commission Oil & Gas Conservation Division

Form KSONA-1
July 2014
Form Must Be Typed
Form must be Signed
All blanks must be Filled

CERTIFICATION OF COMPLIANCE WITH THE KANSAS SURFACE OWNER NOTIFICATION ACT

This form must be submitted with all Forms C-1 (Notice of Intent to Drill); CB-1 (Cathodic Protection Borehole Intent); T-1 (Request for Change of Operator Transfer of Injection or Surface Pit Permit); and CP-1 (Well Plugging Application).

Any such form submitted without an accompanying Form KSONA-1 will be returned.

Select the corresponding form being filed: C-1 (Intent) C	CB-1 (Cathodic Protection Borehole Intent) T-1 (Transfer) CP-1 (Plugging Application)			
OPERATOR: License #	Well Location:			
Name:				
Address 1:	County:			
Address 2:				
City: State: Zip:+	If filing a Form T-1 for multiple wells on a lease, enter the legal description of			
Contact Person:	the lease below:			
Phone: () Fax: ()	<u> </u>			
Email Address:				
Surface Owner Information:				
Name:				
Address 1:	sheet listing all of the information to the left for each surface owner. Surface owner information can be found in the records of the register of deeds for the			
Address 2:	county, and in the real estate property tax records of the county treasurer.			
City:				
the KCC with a plat showing the predicted locations of lease roads	Cathodic Protection Borehole Intent), you must supply the surface owners and so, tank batteries, pipelines, and electrical lines. The locations shown on the platered on the Form C-1 plat, Form CB-1 plat, or a separate plat may be submitted.			
☐ I certify that, pursuant to the Kansas Surface Owner No owner(s) of the land upon which the subject well is or will CP-1 that I am filing in connection with this form; 2) if the form; and 3) my operator name, address, phone number,				
KCC will be required to send this information to the surfa	s). I acknowledge that, because I have not provided this information, the ace owner(s). To mitigate the additional cost of the KCC performing this ldress of the surface owner by filling out the top section of this form and to the KCC, which is enclosed with this form.			
If choosing the second option, submit payment of the \$30.00 hard form and the associated Form C-1, Form CB-1, Form T-1, or Form	ndling fee with this form. If the fee is not received with this form, the KSONA-1 m CP-1 will be returned.			
I hereby certify that the statements made herein are true and corr	rect to the best of my knowledge and belief.			
Date: Signature of Operator or Agent:	Title:			





STATE OF KANSAS, BLLIS COUNTY, SS Rebecca Herzog, Register of Deeds

Book: 936 Page: 644

Receipt #: 233709 Pages Recorded: 1

Date Recorded: 10/17/2018 8:28:57 AM

AMENDMENT TO OIL AND GAS LEASE

WHEREAS, on December 1, 1999, Allen Brull and Karen Brull, his wife, executed and delivered to Tri United, Inc., an Oil and Gas Lease for a period of two (2) years from the date of the lease and as long thereafter as oil or gas or either of them, was produced from lands covered by the lease as therein provided, which lease is recorded in the office of the Ellis County Register of Deeds at Book 494, page 653, (hereinafter Subject Lease) and covers the following described land in the County of Ellis, State of Kansas, to-wit:

> Northwest Quarter (NW/4) of Section Two (2), Township Fifteen (15) South, Range Eighteen (18) West (hereinafter Tract 1);

AND WHEREAS, the Subject Lease has been propelled into its secondary term by continuous production of oil and is now in full force and effect;

AND WHEREAS, the Subject Lease is now owned by Black Rock Resources, LLC (hereinafter Leaseowner) and Allen I. Brull and Karen R. Brull, as Trustees of the Allen I. Brull Living Trust dated August 16, 2002, (hereinafter Landowner) is the owner of Tract 1 and also the owner of the following tract of land, to-wit:

> Southwest Quarter (SW/4) of Section Two (2), Township Fifteen (15) South, Range Eighteen (18) West, Ellis County, Kansas (Tract 2);

AND WHEREAS the Landowner and Leaseowner wish to amend the Subject Lease to include Tract 2 in the oil and gas lease so that all references in the Subject Lease to the land, lands or premises leased will reference to the West Half (W/2) of Section Two (2), Township Fifteen (15), Range Eighteen (18), Ellis County, Kansas, containing 320 acres, more or less:

NOW, THEREFORE, the undersigned, Landowner and Leaseowner hereby amend the Subject Lease by adding Tract 2 to the lease, and the Landowner does hereby grant, lease and let exclusively to Leaseowner all of Tract 1 and Tract 2 described herein above upon the terms and conditions set forth in the Subject Lease as herein amended.

Except as hereinabove amended, all other terms and provisions of the Subject Lease remain in full force and effect.

THIS AMENDMENT to the oil and gas lease is binding upon the parties hereto, and their respective heirs, successors, devisees, administrators, executors, beneficiaries and assigns.

Black Lock Per

SIGNED on the date set forth in the acknowledgments below.	
Allen I. Brull Living Trust UAD 08/16/2002	Black Rock Resources, LLC
Allen I. Brull, Trustee By:	Jesse Dinkel, Manager
Karen R. Brull, Trustee	
STATE OF KANSAS, ELLIS COUNTY, ss:	
This instrument was acknowledged before me this https://dx.doi.org/10.16/2016/ day of and Karen Brull as Trustees of the Allen I. Brull Living Trust U	f October , 2018, by Allen Brull AD 8/16/2002.
Notary Public My Ap	ppointment Expires: 7/29/2/
STATE OF KANSAS, RUSSELL COUNTY, ss:	Matthew R. Morris NOTARY PUBLIC - State of Kansas ly Appt. Exp. 7/29/2/
This instrument was acknowledged before me on this 9th	_ day of <u>October</u> , 2018, by Jesse
Dinkel, Manager of Black Rock Resources, LLC, a limited liabi	lity company.
a_1 , a_1/a_2	

My Appointment Expires:

Matthew R. Morris

KENNETH L. COLE

Woelk & Cole

Attorneys at Law

DANIEL W. KRUG, ASSOCIATE

JOHN C. WOELK (1920-2001)

January 24, 2019

ExTex Division Order Services, Agent Coffeyville Resources Refinery and Marketing Attn: Denise Harris

Attn: Denise Harris

Via email: denise@extellc.com

4 S. KANSAS, P.O. BOX 431 RUSSELL, KANSAS 67665 (785) 483-3711 FAX: 483-2983

Re:

Property # 800086-Brull

W/2 2-15-18, Ellis County, Kansas

Dear Ms. Harris:

Black Rock Resources, LLC has asked me to forward information to you for preparation of a new division order. Production was previously purchased under these lands by Plains Marketing on the NW/4 of said section 2 and by CHS McPherson on the SW/4 of said section 2. Copies of the pay lists from Plains and CHS are attached.

The Alex Leiker Lease (CHS Pay List) that covered the SW/4 of Section 2 was released and the land was added into the Brull Lease that originally covered the NW/4 of Section 2. The Amendment to the Brull Oil and Gas Lease changing the acreage leased to the W/2 was recorded at Book 936, Page 644 and a copy is attached. The prior Leiker Lease was released and an attached both the original and corrective release of the same.

The Brull division order from Plains shows the royalty payable to Allen Brull and Karen Brull. The Brulls had actually conveyed their interest to the Allen I. Brull Living Trust UAD 08/16/2002 by deed recorded at Book 540, Page 5. A copy of that deed is attached.

The full working interest in the Brull Lease was acquired by Black Rock Resources by assignments recorded at Book 933, Page 712, Book 933, Page 713, Book 933, Page 714 and corrective assignment at Book 940, Page 595. Copies of those assignments are attached.

Black Rock Resources then assigned the working interest to various investors by assignment recorded at Book 938, Page 832. A copy of that assignment is also attached.

I prepared a schedule of ownership working off of the underlying pay lists from Plains for the royalty and working interest, and the CHS pay list for royalty only (since that lease was released and the acreage added to the Brull Lease). That pay list is attached. There are no overriding royalties.

If you have questions or need additional information to complete processing the revised division orders, do not hesitate to contact me. Thank you for your assistance.

Very truly yours,

Kenneth L. Cole

KLC:cc Enclosures

Xc: Black Rock Resources, LLC

DIVISION OF INTEREST REPORT

RUN DATE 10-23-18 REPORT NO. 71-90-7650-01 PAGE 1

RUN TIME 11:38:26

DIV LEASE SS

OPERATOR INFORMATION

01 927140 BRULL 0619533

COUNTY ELLIS

TRI UNITED, INC 950 270TH AVENUE HAYS KS

STATE KANSAS

ZIP 67601

OWNER INFORMATION

0699746 EUGENE LEIKER D/B/A TRI-UNITED INC

950 270TH AVE HAYS KS

INTEREST TYPE WI

PAY STATUS 40 PAYABLE DOI 0.65625000

EFFECTIVE DATE 08-01-06 PRODUCER TYPE DESC. NOT FOUND PROD EFF DATE

ZIP 676019503

0713032 ALLEN BRULL AND KAREN BRULL 2146 BUTTERFIELD TRL ROAD

VICTORIA KS

INTEREST TYPE RI PAY STATUS 40 PAYABLE DOI 0.12500000

EFFECTIVE DATE 09-01-01

PRODUCER TYPE DESC NOT FOUND PROD EFF DATE - -

ZIP 67671

0713032 ALLEN BRULL AND KAREN BRULL 2146 BUTTERFIELD TRL ROAD

VICTORIA KS

INTEREST TYPE WI

PAY STATUS 40 PAYABLE DOI 0.10937500

EFFECTIVE DATE 08-01-06

PRODUCER TYPE DESC NOT FOUND PROD EFF DATE

*** ***

ZIP 67671

*** THIS DIVISION OF INTEREST REFLECTS THE MANNER IN WHICH SETTLEMENTS WERE
*** LAST MADE BUT DOES NOT NECESSARILY REFLECT RECORD TITLE TO THE INTERESTS

*** REFLECTED HEREON. IT IS FURNISHED AS AN ACCOMMODATION ONLY AND ANYONE

*** RELYING THEREON DOES SO AT HIS OWN RISK AND WITHOUT RECOURSE AGAINST

*** PLAINS MARKETING, L.P.

DIVISION OF INTEREST REPORT

RUN DATE 10-23-18

REPORT NO. 71-90-7650-01

PAGE 2

RUN TIME 11:38:26

DIV-LEASE 01 927140

BRULL

0746345 CHRIS BRULL

2435 BUTTERFIELD TRAIL ROAD

VICTORIA KS

INTEREST TYPE WI

PAY STATUS 40 PAYABLE DOI 0.10937500

EFFECTIVE DATE 04-01-06

PRODUCER TYPE DESC. NOT FOUND PROD EFF DATE --

ZIP 67671

1.00000000

^{***} THIS DIVISION OF INTEREST REFLECTS THE MANNER IN WHICH SETTLEMENTS WERE

*** LAST MADE BUT DOES NOT NECESSARILY REFLECT RECORD TITLE TO THE INTERESTS

*** REFLECTED HEREON. IT IS FURNISHED AS AN ACCOMMODATION ONLY AND ANYONE

*** RELYING THEREON DOES SO AT HIS OWN RISK AND WITHOUT RECOURSE AGAINST

^{***} PLAINS MARKETING, L.P.

CHS McPherson Refinery Inc. 2000 S Main McPherson, KS 67460

Basic Division Order Owners

Lease #

64895

Alex Leiker


Operator -

ALLEN BRULL

RR 1 BOX 52

VICTORIA KS 67671-0000

Owner	Suspense	DecInt	Int Type
ALLEN L BRULL LIVING TRUST DTD 8/16/02 ALLEN L BRULL &/OR KAREN BRULL TRUSTEES 2146 BUTTERFIELD TRAIL RD VICTORIA KS 67671-9621 14794 XXX-XX-9003	MIN50	0.1250000	RI
ALLEN L BRULL LIVING TRUST DTD 8/16/02 ALLEN L BRULL &/OR KAREN BRULL TRUSTEES 2146 BUTTERFIELD TRAIL RD VICTORIA KS 67671-9621 14794 XXX-XX-9003	MIN50	0.8476563	VVI
NANCY G HOLLAND (RI & ORI INTERESTS) PO BOX 206 RUSSELL KS 67665-0206 36994 XXX-XX-5352	MIN50	0.0068359	ORRI
CATHERINE HOLLAND PO BOX 164 RUSSELL KS 67665-0164 39479 XXX-XX-7419	MIN50	0.0068359	ORRI
IMA KAYE SHAFFER PO BOX 471 RUSSELL KS 67665-0471 78263 XXX-XX-2532	MIN50	0.0136719	ORRI
Total Interest		1.0000000	





STATE OF KANSAS, ELLIS COUNTY, SS Rebecca Herzog, Register of Deeds

Book: 936 Page: 644

Receipt #: 233709 Pages Recorded: 1

Total Foes: \$21.00

Date Recorded: 10/17/2018 8:28:57 AM

AMENDMENT TO OIL AND GAS LEASE

WHEREAS, on December 1, 1999, Allen Brull and Karen Brull, his wife, executed and delivered to Tri United, Inc., an Oil and Gas Lease for a period of two (2) years from the date of the lease and as long thereafter as oil or gas or either of them, was produced from lands covered by the lease as therein provided, which lease is recorded in the office of the Ellis County Register of Deeds at Book 494, page 653, (hereinafter Subject Lease) and covers the following described land in the County of Ellis, State of Kansas, to-wit:

Northwest Quarter (NW/4) of Section Two (2), Township Fifteen (15) South, Range Eighteen (18) West (hereinafter Tract 1);

AND WHEREAS, the Subject Lease has been propelled into its secondary term by continuous production of oil and is now in full force and effect;

AND WHEREAS, the Subject Lease is now owned by Black Rock Resources, LLC (hereinafter Leaseowner) and Allen I. Brull and Karen R. Brull, as Trustees of the Allen I. Brull Living Trust dated August 16, 2002, (hereinafter Landowner) is the owner of Tract 1 and also the owner of the following tract of land, to-wit:

Southwest Quarter (SW/4) of Section Two (2), Township Fifteen (15) South, Range Eighteen (18) West, Ellis County, Kansas (Tract 2);

AND WHEREAS the Landowner and Leaseowner wish to amend the Subject Lease to include Tract 2 in the oil and gas lease so that all references in the Subject Lease to the land, lands or premises leased will reference to the West Half (W/2) of Section Two (2), Township Fifteen (15), Range Eighteen (18), Ellis County, Kansas, containing 320 acres, more or less;

NOW, THEREFORE, the undersigned, Landowner and Leaseowner hereby amend the Subject Lease by adding Tract 2 to the lease, and the Landowner does hereby grant, lease and let exclusively to Leaseowner all of Tract 1 and Tract 2 described herein above upon the terms and conditions set forth in the Subject Lease as herein amended.

Except as hereinabove amended, all other terms and provisions of the Subject Lease remain in full force and effect.

THIS AMENDMENT to the oil and gas lease is binding upon the parties hereto, and their respective heirs, successors, devisees, administrators, executors, beneficiaries and assigns.

SIGNED on the date set forth in the acknowledgments below.

UAD 08/16/2002	Black Rock Resources, LLC
Allen I. Brull, Trustee Karen R. Brull, Trustee	By: Jesse Dinkel, Manager
STATE OF KANSAS, ELLIS COUNTY, ss:	
This instrument was acknowledged before me this and Karen Brull as Trustees of the Allen I. Brull Living	day of October, 2018, by Allen Brull Trust UAD 8/16/2002.
I hall I I have	
Notary Public	My Appointment Expires: 7/29/2/
STATE OF KANSAS, RUSSELL COUNTY, ss:	Matthew R. Morris NOTARY PUBLIC - State of Kansas My Appt. Exp. 22122
This instrument was acknowledged before me on this Dinkel, Manager of Black Rock Resources, LLC, a limit	s GH, day of A. I.

My Appointment Expires:

Matthew R. Morris

My Appt. Exp.

lack Lock Res.

Book: 936 Page: 645

RELEASE OF OIL AND GAS LEASE

KNOW ALL PERSONS BY THESE PRESENTS:

That the undersigned, Alen T. Brul / Kann R. Brull, does hereby release, relinquish, and surrender all right, title and interest the undersigned has in and to the following described oil and gas lease:

and gas lease:

Date: August 18, 1956
Lessor: Alex B. Leiter and Margaret Leiter, his wife.,
Book/page: 155 / 380
Description: The Southwest Quarter (sw/4) of Section 2, Township 155
Runge 18W (Tract 2)

Signed this 9th day of October, 20/8.

Cleen & Breell

Karan & Breell

COUNTY, ss:

BE IT REMEMBERED, that on this 9th day of October, 20/8, before me, the undersigned Notary Public, within and for said County and State, came

Allen J. Broll and Karen R. Broll, personally known to me to be the identical

IN WITNESS WHEREOF, I have subscribed my name and official seal on the day and year last above-written.

person who executed the above and foregoing RELEASE OF OIL AND GAS LEASE and duly

acknowledged the execution of the same for the uses and purposes therein set forth.

Notary Public

My Appointment Expires:

7/29/21

Matthew R. Morris
NOTARY PLIBLIC - State of Kansas
My Appt. Exp. 29/2/

STATE OF KANSAS, BLLIS COUNTY, SS Rebecca Herzog, Register of Deeds

Book: 936 Page: 645

Receipt #: 233710 Pages Recorded: 1

Total Fees: \$21.00

Kelmen dengag

Photo
Direct
In Direct
Numerical
Chaptered

Bate Reported: 10/17/2018 8:31:12 AM



Black Rock Res

Book: 940 Page: 594

Receipt #: 234894 Pages Recorded: 1 Total Fees: \$21.00

Date Recorded: 1/16/2019 9:35:45 AM

CORRECTIVE RELEASE OF OIL AND GAS LEASE





KNOW ALL PERSONS BY THESE PRESENTS:

That the undersigned, Allen I. Brull and Karen R. Brull as trustees of the Allen L. Brull Living Trust dated 8/16/02 does hereby release, relinquish, and surrender all right, title and interest the undersigned has in and to the following described oil and gas lease:

Date:

August 18, 1956

Lessor:

Alex B. Leiker and Margaret Leiker, his wife

Book/page:

155/380

Description:

The Southwest Quarter (SW/4) of Section Two (2), Township \checkmark

Fifteen (15) South, Range Eighteen (18) West, Ellis County,

Kansas

day of January, 2019.

alley,	2			al
Allen I. Brul	l, T	rus	stee	:

STATE OF KANSAS, RUSSELL COUNTY, ss:

BE IT REMEMBERED, that on this 11th day of January, 2019, before me, the undersigned Notary Public, within and for said County and State, came Allen I. Brull and Karen R. Brull as trustees of the Allen L. Brull Living Trust dated 8/16/02, personally known to me to be the identical persons who executed the above and foregoing CORRECTIVE RELEASE OF OIL AND GAS LEASE and duly acknowledged the execution of the same for the uses and purposes therein set forth.

IN WITNESS WHEREOF, I have subscribed my name and official seal on the day and year last above-written.

My Appointment Expires:

KENNETH L. COLE My Appointment Expires March 25, 2020

Kenneth L. Cole

RECORDING REQUESTED BY
PARMAN, EASTERDAY & PITCOCK, LLP
WHEN RECORDED MAIL TO:
PARMAN, EASTERDAY & PITCOCK, LLP
113 W. 11TH STREET
HAYS, KS 67601

STATE OF DEAL STATE OF BLLIS COUNTY AND STAT

ELLIS COUNTY

This instrument was filed for record

SEP 1 6 2002

oe 13/2 Register of Deeds

SPACE ABOVE FOR RECORDER'S USE

Quitclaim Deed

NO REAL ESTATE SALES VALIDATION QUESTIONNAIRE REQUIRED KSA 79-1437 E A 7

For no consideration, ALLEN I. BRULL, also known as ALLEN BRULL, and KAREN R. BRULL, do hereby Remise, Release and Quitclaim to ALLEN I. BRULL and KAREN R. BRULL, Trustees, or their successors in trust, under the ALLEN I. BRULL LIVING TRUST dated August 16, 2002, and any amendments thereto, all their interest in and to the following described real property in the County of ELLIS, State of KANSAS.

Photo Miles In Direct Miles In

(

SEP

SEE	AI	IA	CHED	EXHIBIT	Al	OR	LEGAL	DESCRI	TIONS

MAIL FUTURE TAX STATEMENTS TO: ALLEN AND KAREN BRULL, 2146 BUTTERFIELD TRAIL ROAD, VICTORIA, KS 67671

EXHIBIT A LEGAL DESCRIPTION

The Northwest Quarter (NW/4) and the West Half of the Northeast Quarter (W/2 NE/4) of Section Thirty-three (33), Township Fourteen (14) South, Range Seventeen (17) West of the 6th P.M., Ellis County, Kansas. EXCEPT AND SUBJECT to any easements, restrictions and rights-of-way as the same may appear of record.

The West Half (W/2) of Section Two (2), Township Fifteen (15) South, Range Eighteen (18) West of the 6th P.M., Ellis County, Kansas.

Book: 933 Page: 712

ASSIGNMENT OF OIL AND GAS LEASE

KNOW ALL MEN BY THESE PRESENTS: That the undersigned,
Tri United, Inc. 950 270th Ave Hays, Ks 67601 Hereinafter called Assignor (whether one or more), for and in consideration of One Dollar (\$1.00) the receipt whereof is hereby acknowledged, does hereby sell, assign, transfer and set over unto Black Rock Resources, LLC. P.O. Box 553 Russell, Ks 67665
(hereinafter called Assignee),All_Workinginterest in and to the oil and gas lease dated
December 1st, 1999 , from
December 1st, 1999 , from Allen Brull and Karen Brull his wife , lessor
to <u>Tri United</u> , Inc. , lessee recorded in book <u>494</u> , page <u>653</u> insofar as said lease covers the following described
land in Ellis County, State of Kansas:
NorthWest Quarter (NW/4) of Section Two (2), Township Fifteen (1) south, Range (18) west; Ellis County, Kansas
(Effective August 1, 2018 at 7:00 am)
of Section 2 Township 15s Range 18w and containing 160 acres, more or less together with the rights incident thereto and the personal property thereon, appurtenant thereto, or used or obtained in connection therewith.
And for the same consideration the Assignor covenants with the Assignee, its or his heirs, successors or assigns: That the Assignor is the lawful owner of and has good title to the interest above assigned in and to said lease, estate, rights and property, free and clear from all liens, encumbrances or adverse claims; That said lease is a valid and subsisting lease on the land above described, and all rentals and royalties due thereunder have been paid and all conditions necessary to keep the same in full force have been duly performed, and that the Assignor will warrant and forever defend the same against all persons whomsoever, lawfully claiming or to claim the same.
EXECUTED, This 7th day of August, 2018
Tri United, Inc.
E de Gar
Eugene E. Leiker, President STATE OF KANSAS) ACKNOWLEDGMENT FOR INDIVIDUAL (Kans. Okla. And Colo.)) SS:
COUNTY OF ELLIS)
Before me, the undersigned, a Notary Public, within and for said County and State, on this
day of, personally appeared
and
to me personally known to be the identical person who executed the within and foregoing instrument and acknowledged to me that executed the same as free and voluntary act and deed for the uses and purposes therein set forth. IN WITNESS WHEREOF, I have hereunto set my hand and official seal the day and year last above
written.
My commission expires Notary Public
STATE OF KANSAS) ACKNOWLEDGMENT FOR CORPORATION
) SS: COUNTY OF ELLIS
Be it remembered that on this
written.
My commission expires 1-27-20 Notary Public
ARRY AUR Jill A. Jones
Notary Public STATE OF KANSAS, ELLIS COUNTY, SS State of Kansas Rebecca Herzog, Register of Deeds
STATE OF MAKINS My App. Exp.1-27-20 Book: 933 Page: 712
Photo Receipt #: 232721 Total Fees: \$21.00
Direct Register of Deeds: Rouses Asses

Date Recorded: 8/8/2018 2:10:26 PM

Black Rock Resources

Book: 933 Page: 713

ASSIGNMENT OF OIL AND GAS LEASE

KNOW ALL	MEN BY	THESE PRESENTS:
Tha	t the under	signed,

Chris Brull, 2146 Butterfield Trl Rd. Victoria, Ks 67671 Hereinafter called Assignor (whether one or more), for and in consideration of One Dollar (\$1.00) the receipt whereof is hereby acknowledged, does hereby sell, assign, transfer and set over untoBlack Rock Resources, LLC. P.O. Box 553 Russell, Ks 67665
(hereinafter called Assignee), All Working interest in and to the oil and gas lease dated
December 1st, 1999 , from Allen Brull and Karen Brull his wife. , lessor
recorded in book 494 , page 653 insofar as said lease covers the following described
land inEllisCounty, State of Kansas:
Northwest Quarter (NW/4), of Section Two (2), Township Fifteen (15) south, Range Eighteen (18) west; Ellis County, Kansas
(Effective August 1, 2018 at 7:00 am)
of Section 7 Township 15s Range 18w and containing 160 acres, more or less together with the rights incident thereto and the personal property thereon, appurtenant thereto, or used or obtained in connection therewith. And for the same consideration the Assignor covenants with the Assignee, its or his heirs, successors or assigns: That the Assignor is the lawful owner of and has good title to the interest above assigned in and to said
lease, estate, rights and property, free and clear from all liens, encumbrances or adverse claims; That said lease is a valid and subsisting lease on the land above described, and all rentals and royalties due thereunder have been paid and all conditions necessary to keep the same in full force have been duly performed, and that the Assignor will warrant and forever defend the same against all persons whomsoever, lawfully claiming or to claim the same.
EXECUTED, This 7th day of August 2018
Chris Brull
STATE OF KANSAS) ACKNOWLEDGMENT FOR INDIVIDUAL (Kans. Okla. And Colo.)
) SS: COUNTY OF ELLIS)
Before me, the undersigned, a Notary Public, within and for said County and State, on this 14h day of August 2018 personally appeared Chris Brull, a single man,
and
to me personally known to be the identical person who executed the within and foregoing instrument and acknowledged to me that

Black Rock Resources

Book: 933 Page: 714

ASSIGNMENT OF OIL AND GAS LEASE

KNOW ALL MEN BY THESE PRESENTS:
That the undersigned, Allen I. Brull Living Trust dated August 16, 2002. 2146 Butterfield Trl Rd. Victoria, Kansas 67671
Hereinaster called Assignor (whether one or more), for and in consideration of One Dollar (\$1.00) the receipt
whereof is hereby acknowledged, does hereby sell, assign, transfer and set over unto Black Rock Resources, LLC. P.O. Box 553 Russell, Kansas 67665
(hereinafter called Assignee), All Working interest in and to the oil and gas lease dated
Allen Brull and Karen Brull his wife.
toTri_United, Inc, lessee recorded in book494, page653insofar as said lease covers the following described
land inE11is County, State of Kansas:
NorthWest Quarter (NW/4) of Section Two (2), Township Fifteen (15) south, Range Eighteen (18) west; Ellis County, Kansas
(Effective August 1, 2018 at 7:00 am)
of Section 2 Township 15s Range 18w and containing 160 acres, more or
obtained in connection therewith.
And for the same consideration the Assignor covenants with the Assignee, its or his heirs, successors or assigns: That the Assignor is the lawful owner of and has good title to the interest above assigned in and to said
rease, estate, rights and property, free and clear from all liens, encumbrances or adverse claims. That said leave is
valid and subsisting lease on the land above described, and all rentals and royalties due therounder have been all
and all conditions necessary to keep the same in full force have been duly performed, and that the Assignor will warrant and forever defend the same against all persons whomsoever, lawfully claiming or to claim the same.
EXECUTED, This day of August, 2018.
Allen & Brull Karen & Brull.
Allen I. Brull Trustee Karen R. Brull Trustee
STATE OF KANSAS) ACKNOWLEDGMENT FOR INDIVIDUAL (Vans Olds And C. L.)
STATE OF KANSAS) ACKNOWLEDGMENT FOR INDIVIDUAL (Kans. Okla. And Colo.)) SS: COUNTY OF ELLIS)
Before me, the undersigned, a Notary Public, within and for said County and State, on this 14h day of 2018, personally appeared Allen I. Brull and Kaven R. Brull,
to me personally known to be the identical and Trust, dated August 16, 2002
to the personally known to be the identical person of who executed the within and force in the personal person of the person of
acknowledged to me that they executed the same as their free and voluntary act and deed for the uses and purposes therein set forth.
IN WITNESS WHEREOF, I have hereunto set my hand and official seal the day and year last above
written. My commission expires 1-27-20 Jill A. Jones Jill Q.
Notary Public State of Kansas Notary Public
CORE OF MANAGE MAY AND FOR 1:27-20
) SS:
COUNTY OF ELLIS)
Be it remembered that on this day of, before me, the undersigned
a Notary Public, duly commissioned, in and for the county and state aforesaid, came
of Kansas, personally known to me to be such officer, and to be the same person who executed as such officer, and
for himself and for said corporation for the uses and purposes therein set forth
IN WITNESS WHEREOF, I have hereunto set my hand and official seal on the day and year last above written.
My commission expires
Notary Public
STATE OF KANSAS, ELLIS COUNTY, SS
Rebecca Herzog, Register of Deeds
Direct PP Receipt #: 232723
Numerical Pages Recorded: 1 Register of Deeds: Research

Date Recorded: 8/8/2018 2:14:22 PM



STATE OF KANSAS, ELLIS COUNTY, SS Rebecca Herzog, Register of Deeds **Book: 940 Page: 595**

Photo
Direct PP R
Numerical PP
Checked

Receipt #: 234895 Pages Recorded: 1 Total Fees: \$21.00

Date Recorded: 1/16/2019 9:40:00 AM



CORRECTIVE ASSIGNMENT OF OIL AND GAS LEASE

KNOW ALL PERSONS BY THESE PRESENTS:

That the undersigned, Allen Brull and Karen Brull, hereinafter called Assignors, for and in consideration of Ten and More Dollars (\$10.00), the receipt and sufficiency of which is hereby acknowledged, does hereby assign, transfer, convey and set over to Black Rock Resources, LLC, hereinafter called Assignee, all of their working interest in and to an oil and gas lease dated December 1, 1999, from Allen Brull and Karen Brull, Lessors, to TriUnited, Inc., Lessee, recorded in Book 494, Page 653 and covering the Northwest Quarter (NW/4) of Section Two (2), Volume Township Fifteen (15) South, Range Eighteen (18) West, Ellis County, Kansas.

This Assignment is made with all rights incident thereto and the personal property thereon, appurtenant thereto or used or obtained in connection therewith.

And for the same consideration the Assignor covenants with the Assignee, its or his heirs, successors or assigns: That the Assignor is the lawful owner of and has good title to the interest above assigned in and to said lease, estate, rights and property, free and clear from all liens, encumbrances or adverse claims; That said lease is a valid and subsisting lease on the land above described, and all rentals and royalties due thereunder have been paid and all conditions necessary to keep the same in full force have been duly performed, and that the Assignor will warrant and forever defend the same against all persons whomsoever, lawfully claiming or to claim the same.

This assignment is to correct and supplement a previous assignment from the Allen I. Brull Living Trust dated August 16, 2002 to Assignee recorded at Book 933, Page 714, and is effective August 1, 2018, notwithstanding the date hereof.

Executed on the 11th day of January , 2019.

Allen Brull


STATE OF KANSAS, RUSSELL COUNTY, ss:

This instrument was acknowledged before me on this 11th day of January , 2019 by Allen Brull and Karen Brull.

Notary Public

My Appointment Expires:

My Appointment Expires March 25, 2020




Book: 938 Page: 832

Receipt #: 234339 Pages Recorded: 1 Total Fees: \$21.00

Date Recorded: 12/10/2018 10:23:13 AM

ASSIGNMENT OF INTEREST IN OIL AND GAS LEAS





KNOW ALL PERSONS BY THESE PRESENTS:

That the undersigned, BLACK ROCK RESOURCES, LLC, hereinafter referred called Assignor, for and in consideration of Ten and More Dollars (\$10.00), the receipt and sufficiency of which is hereby acknowledged, does hereby sell, assign, transfer and set over the full working interest to the following persons and entities in the proportion set opposite each name, to-wit:

Jesse Dinkel and Cassandra Dinkel, JTWROS	14 50%
Colo M. Dimbol and Mint. 1. M. Di 1. 1. MINTED CO.	14.50%
Dan Weinhold and Tracy Weinhold JTWROS	14.50%
Todd L. Dinkel and Andrea J. Dinkel, JTWROS	14.50%
Benjamin R. Trible and Shelby D. Trible, JTWROS	5.00%
Chase Oil, LLC	18.50%
River 3, LLC	18.50%
Th. 1	00.00%

(JTWROS denotes ownership as joint tenants with rights of survivorship and not as tenants in common.)

hereinafter referred to as Assignees, in and to the Oil and Gas Lease described as follows:

Oil and gas lease dated December 1, 1999, from Allen Brull, et al., Lessors, to Tri United, Inc., Lessee, recorded in Book 494, page 653, and covering the following described real estate in Ellis County, Kansas, to-wit:

Northwest Quarter (NW/4) of Section Two (2), Township Fifteen (15) South, Range Eighteen (18) West, and amended to also include the Southwest Quarter (SW/4) of Section Two (2), Township Fifteen (15), Range Eighteen (18) West by amendment dated October 9, 2018, and recorded in Book 936, Page 644.

This Assignment is made with all rights incident thereto, and personal property thereon, appurtenant thereto or used or obtained in connection therewith, but subject to overriding royalties of record.

The working interest conveyed shall be subject to proportionate reduction if it is determined that the lease herein conveyed covers less than one hundred percent (100%) of the oil and gas mineral estate in the lands or if it is determined that the Assignor prior to this assignment owned less than all of the working interest in the lease.

This Assignment shall be binding on and inure to the benefit of the Assignor and Assignees and their respective heirs, legatees, personal representatives, successors and assigns.

Executed on the 7th day of December, 2018, but effective for all purposes as of October 10, 2018.

BLACK ROCK RESOURCES, LLC

Cole Dinkel, Manager

STATE OF KANSAS, RUSSELL COUNTY, ss:

This instrument was acknowledged before me on this 17th day of December, 2018, by Cole Dinkel,

Manager of Black Rock Resources, LLC, a limited liability company.

Notary Public

My Appointment Expires:

KENNETH L. COLE My Appointment Expires March 25, 2020

Kenneth L. Cole

BRULL LEASE PAYLIST

Allen I. Brull Living Trust UAD 08/16/2002 2146 Butterfield Trail Rd., Victoria, KS 67671	RI 100%	WI	NRI 0.125000
Jesse Dinkel and Cassandra Dinkel, JTWROS 1029 E. 7 th St., Russell, KS 67665		14.50%	0.126875
Cole M. Dinkel and Nichole M. Dinkel, JTWROS 1282 N. Franklin St., Russell, KS 67665		14.50%	0.126875
Dan Weinhold and Tracy Weinhold JTWROS P.O. Box 341, Russell, KS 67665		14.50%	0.126875
Todd L. Dinkel and Andrea J. Dinkel, JTWROS 1705 Copper Creek Court, Hays, KS 67601		14.50%	0.126875
Benjamin R. Trible and Shelby D. Trible, JTWROS 4151 Kiel Lyon Rd., New Haven, MO 63068		5.00%	0.0437500
Chase Oil, LLC 18874 E. Katy Tack Rd., Nevada, MO 64772		18.50%	0.161875
River 3, LLC 18874 E. Katy Tack Rd., Nevada, MO 64772		18.50%	0.161875
Totals	100%	1.00	1.000000