Kansas Coalbed Methane Program

Tim Carr, Dave Newell,
Jonathan Lange and Troy Johnson

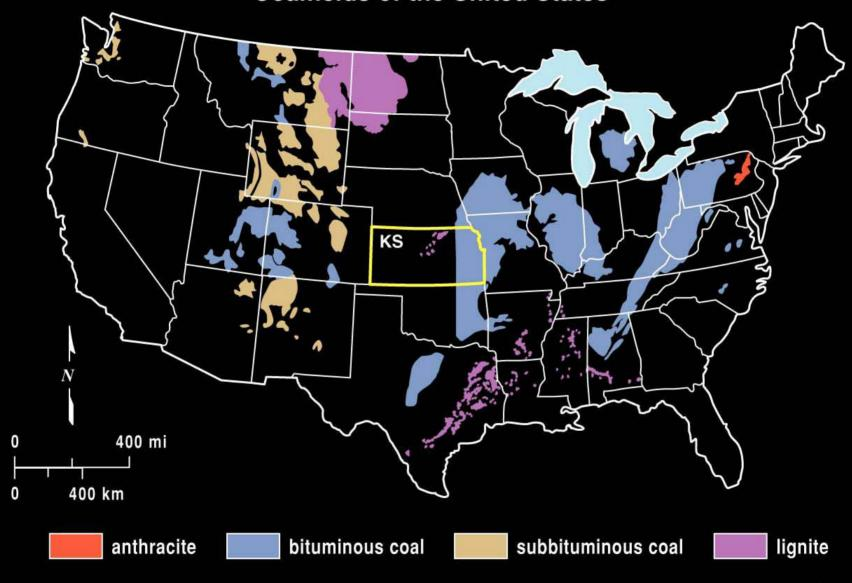




- Understand Activity and Provide Online Access to Data and Information
- Understand Coal Distribution within a Regional Geologic Setting
- Understand Coal Distribution within a Depositional Setting
- Understand Coal Quality




Coalfields of the United States



modified from Trumbull, 1960 (USGS)

Coal in Kansas



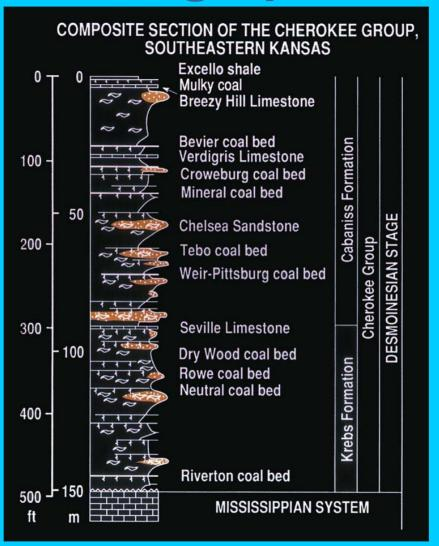


Area of Potential Coalbed Methane Development



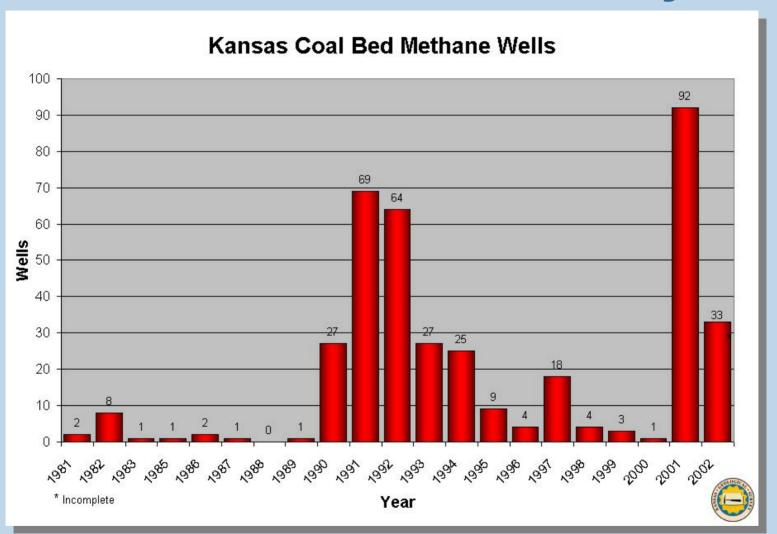


Kansas Stratigraphic Column



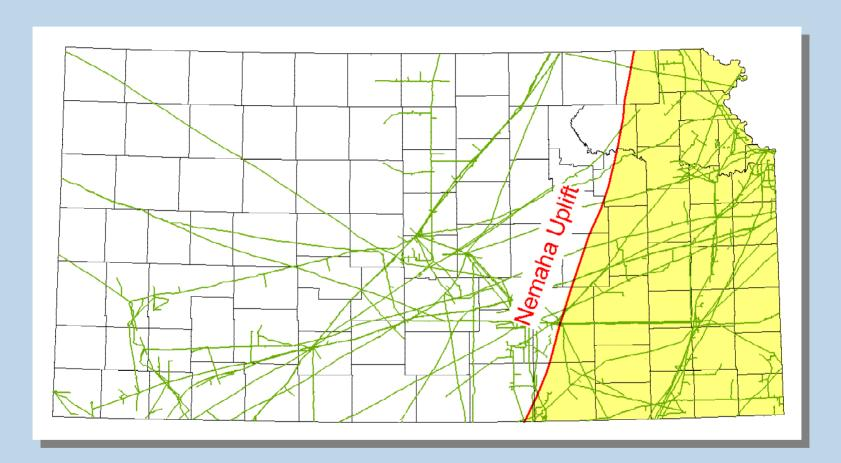


Coalbed Methane Activity





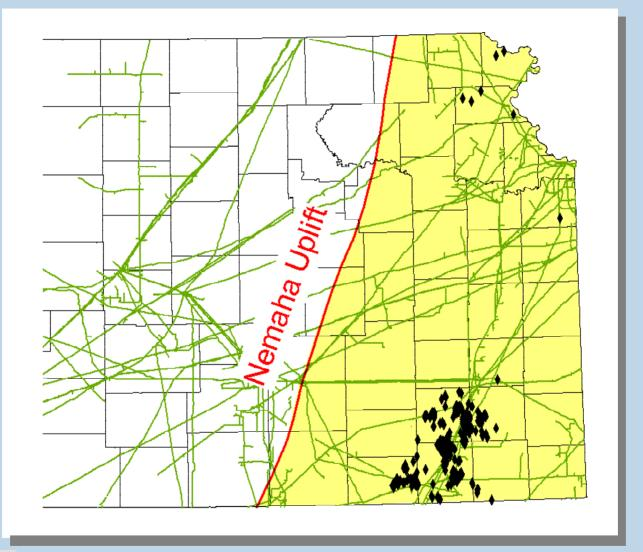
Kansas Major Pipelines



Excellent Pipeline Infrastructure

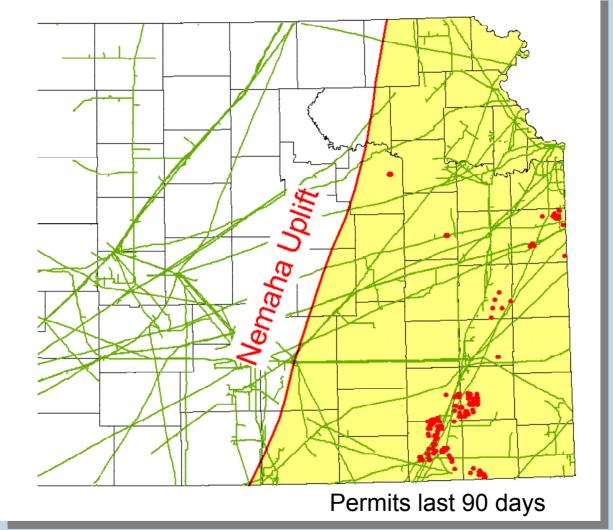


Kansas Coalbed Methane Wells



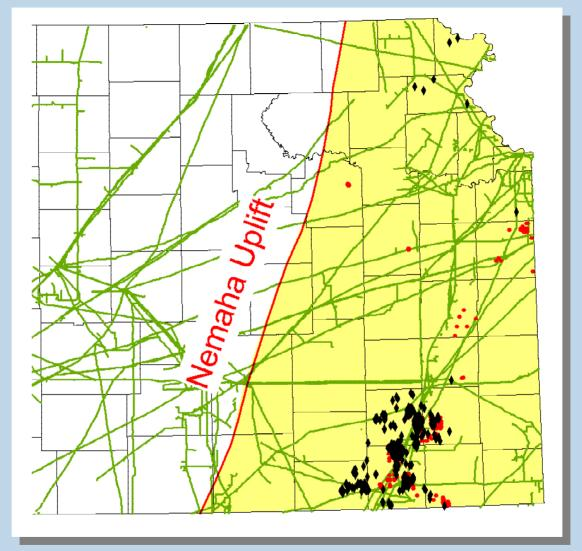


Kansas Coalbed Methane Activity



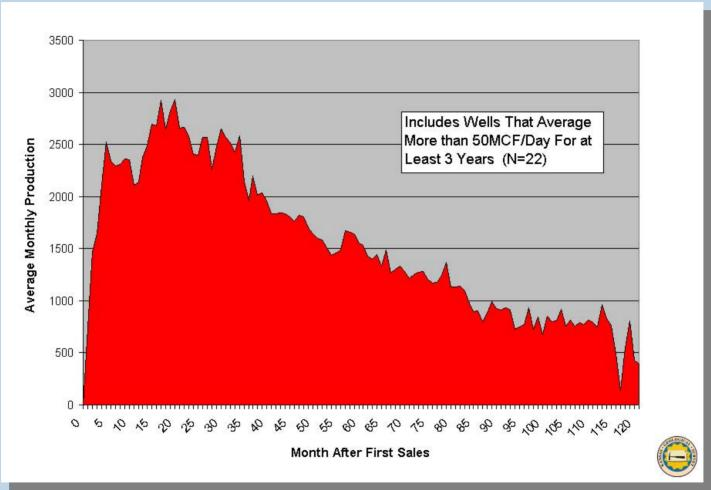


Kansas Coalbed Methane Activity



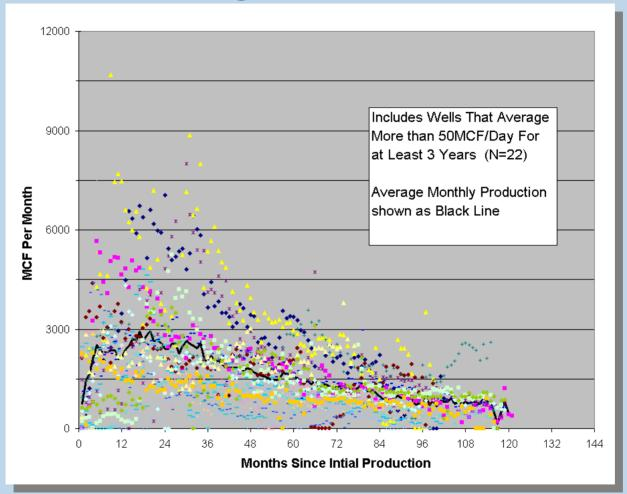


Kansas Coalbed Methane Monthly Production



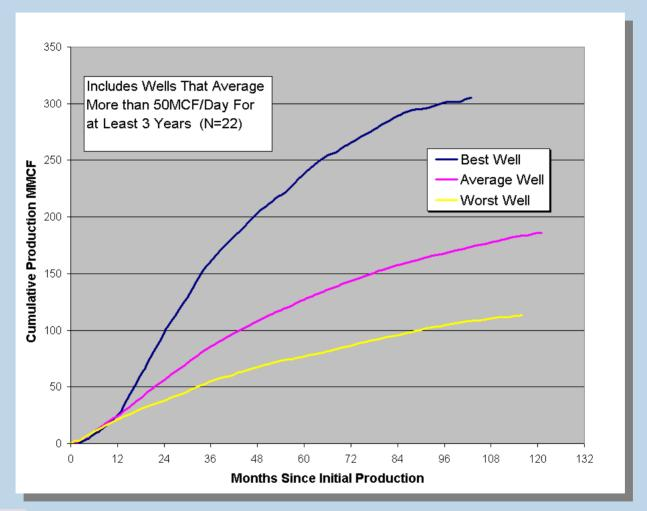


Kansas Coalbed Methane Monthly Production



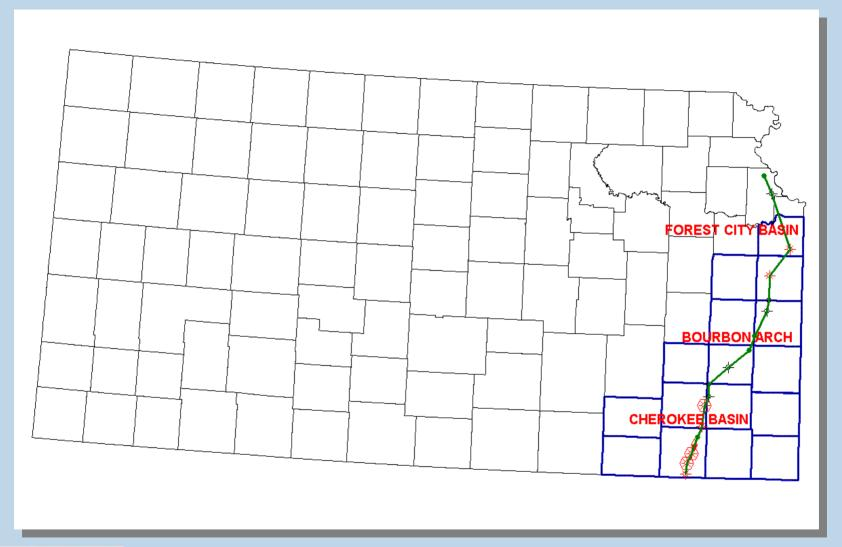


Kansas Coalbed Methane Cumulative Production





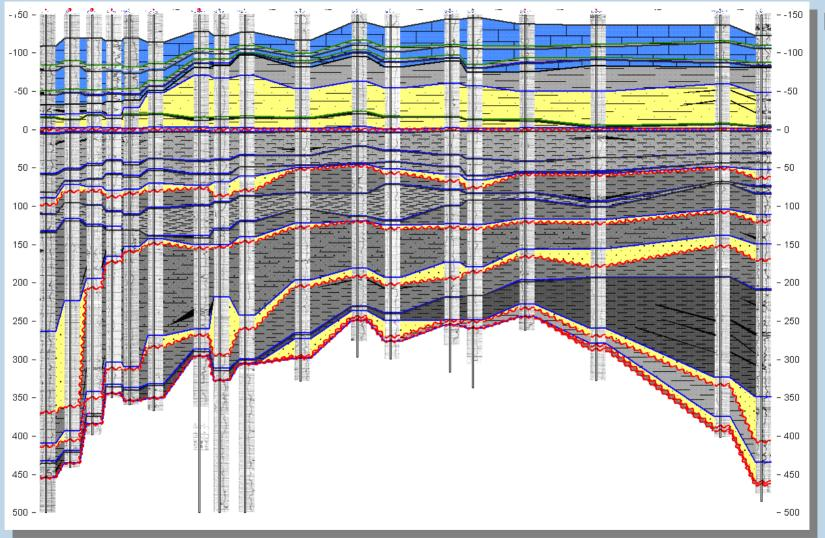
Cherokee Cross-Section





Cherokee Cross-Section

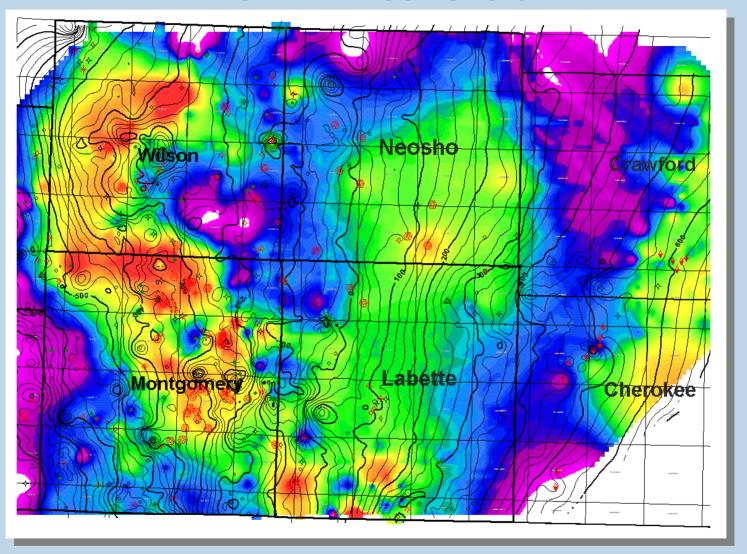
South





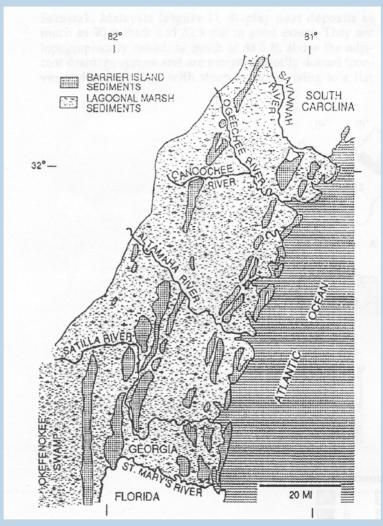


Weir-Pitt Coal





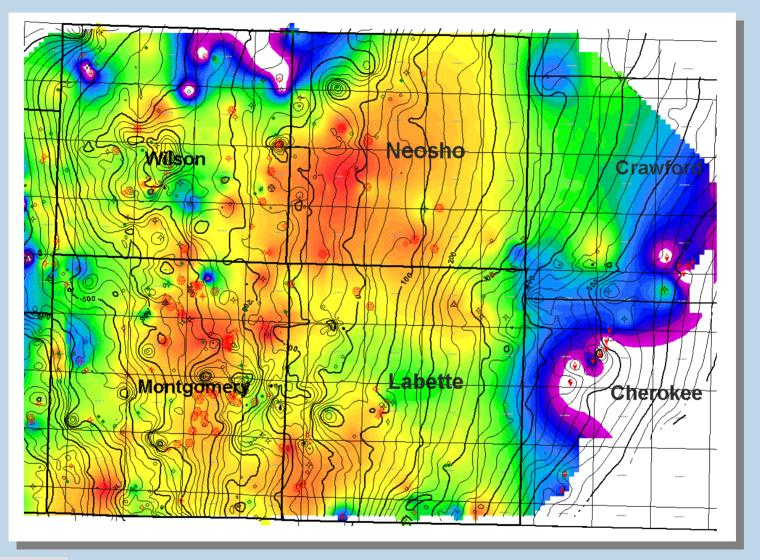
Weir-Pitt Coal



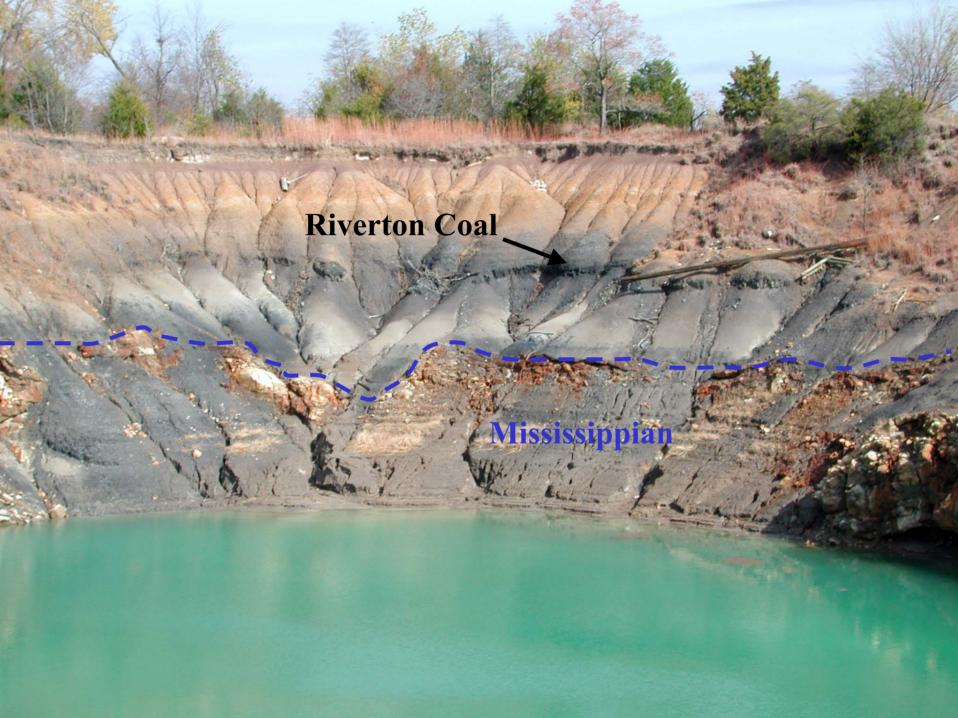
Hoyt and Hails, 1969



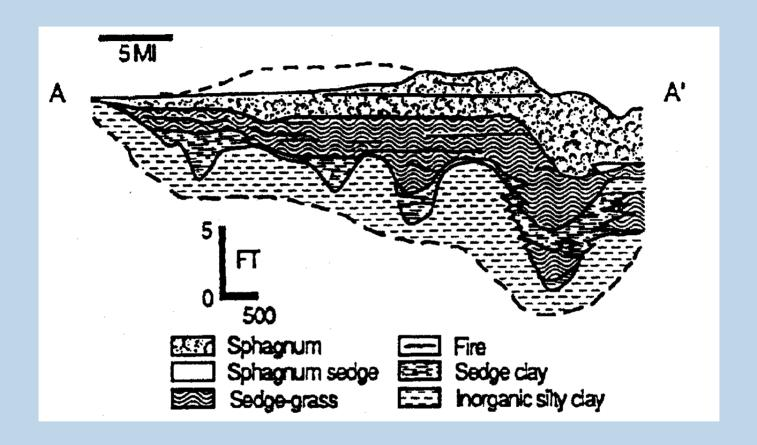
Riverton Coal







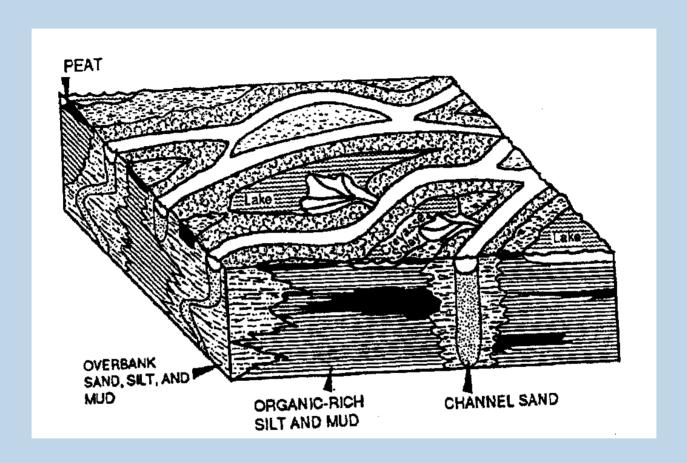
Riverton Coal



Styan and Bustin, 1984



Local Coals



Smith and Smith, 1980







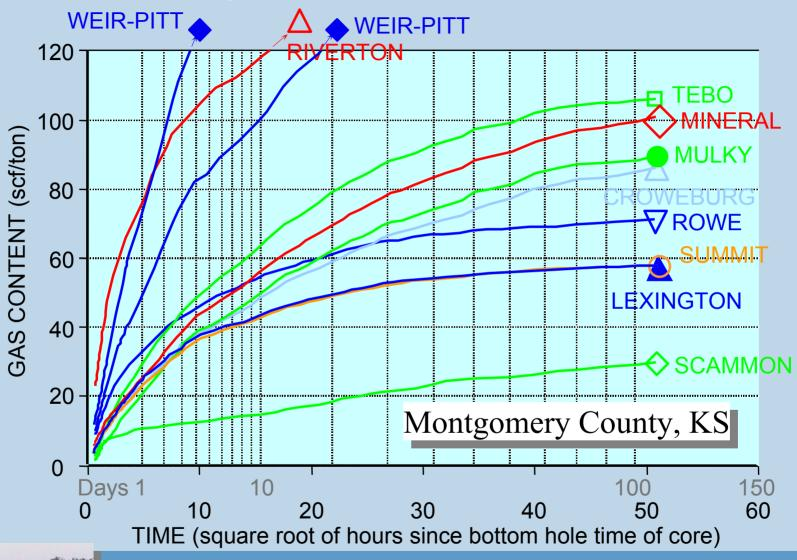




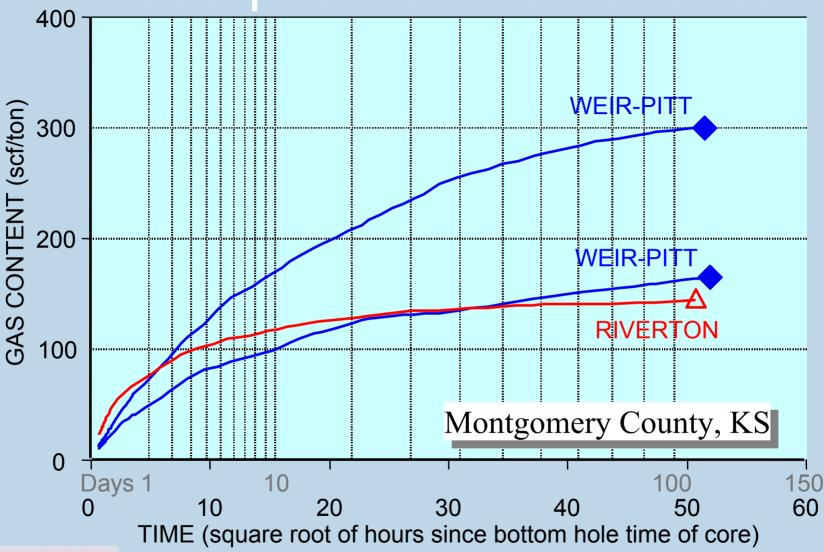


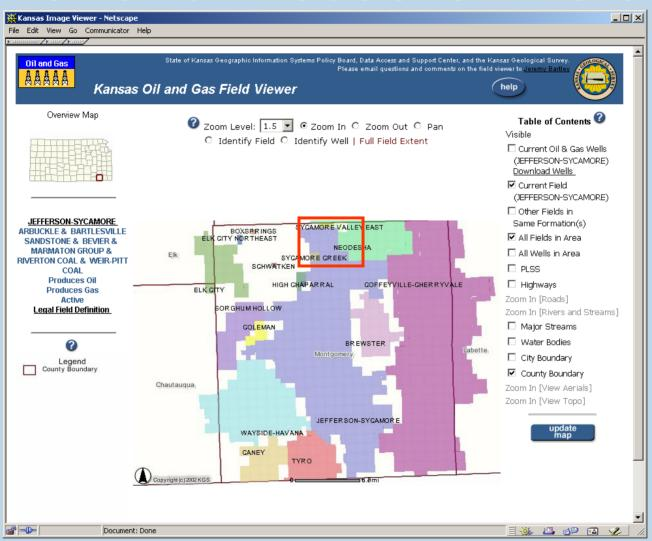


Desorption Characteristics

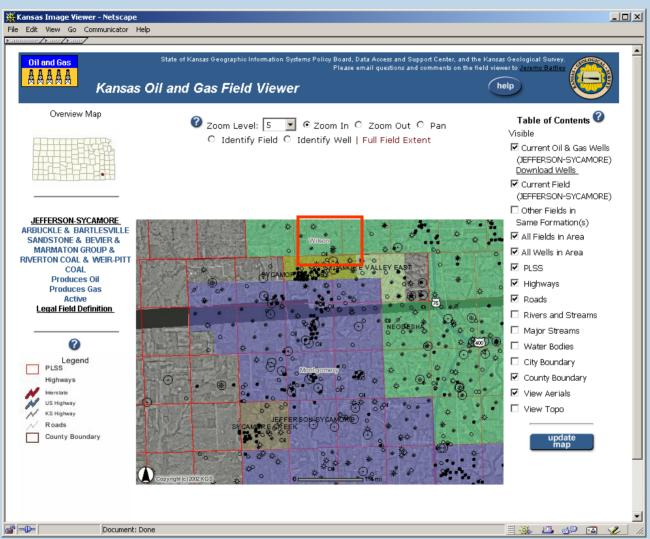




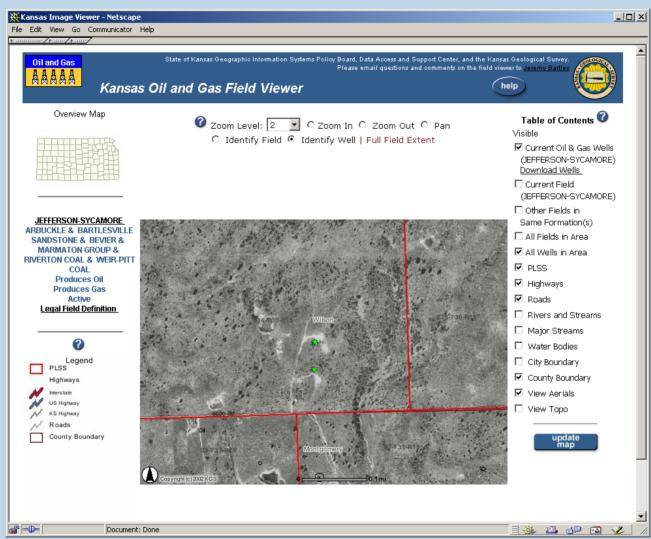








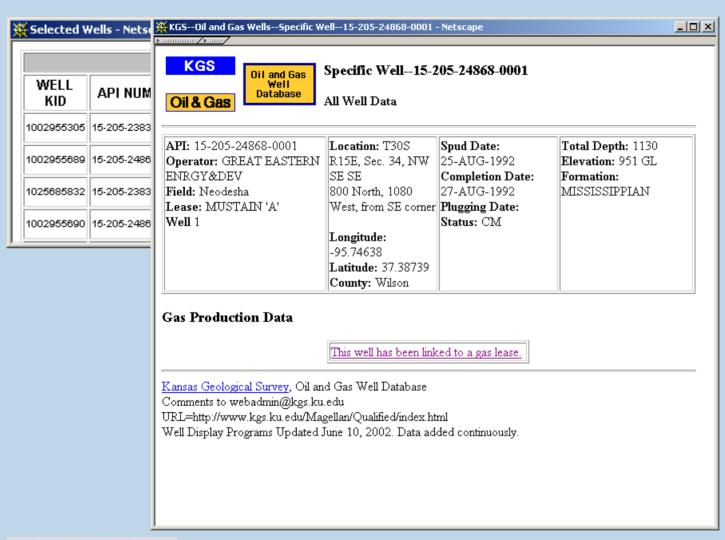




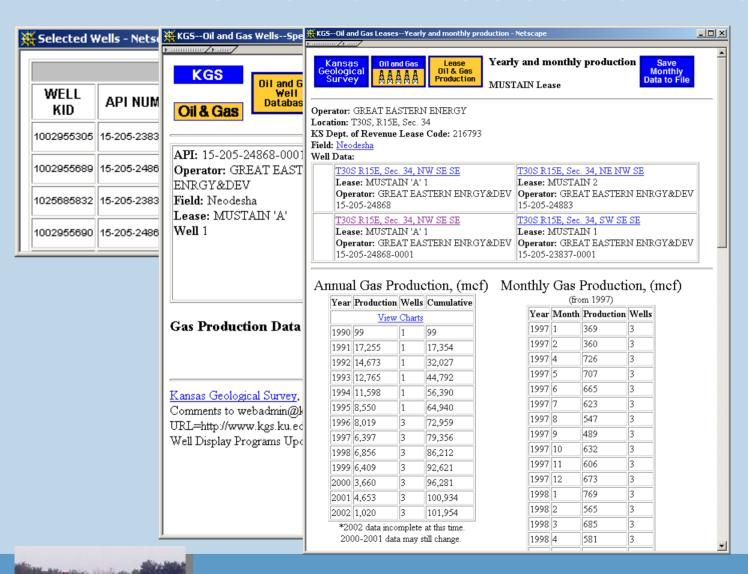


Identify Results - Number of Records Found: 5						
WELL KID	API NUMBER	LONGITUDE	LATITUDE	USPLS	STATUS	DETAIL INFO
1002955305	15-205-23837	-95.746440	37.386570	SWSESE3430S15E	GAS	WELL INFO
1002955689	15-205-24868	-95.746380	37.387390	NWSESE3430S15E	R2AS I	WELL INFO
1025685832	15-205-23837-0001	-95.746440	37.386570	SWSESE3430S15E	IGAS I	WELL INFO
1002955690	15-205-24868-0001	-95.746380	37.387390	NWSESE3430S15E	IL:M	WELL INFO

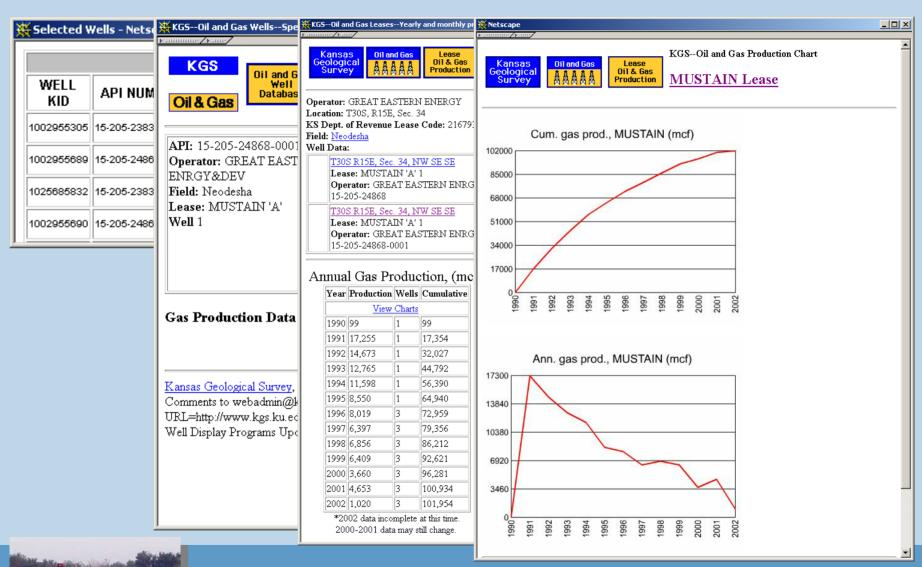












- Understand Activity and Provide Online Access to Data and Information
- Understand Coal Distribution within a Regional Geologic Setting
- Understand Coal Distribution within a Depositional Setting
- Understand Coal Quality

