KOLAR Document ID: 1489217

Form T-1 July 2014 Form must be Typed

KANSAS CORPORATION COMMISSION
OIL & GAS CONSERVATION DIVISION

TRANSFER OF INJECTIO	ANGE OF OPERATOR N OR SURFACE PIT PERMIT with the Kansas Surface Owner Notification Act,		
	nitted with this form.		
Oil Lease: No. of Oil Wells**	Effective Date of Transfer:		
Gas Lease: No. of Gas Wells**	KS Dept of Revenue Lease No.:		
Gas Gathering System:			
Saltwater Disposal Well - Permit No.:	Lease Name:		
Spot Location:	SecTwp R E W Legal Description of Lease:		
Enhanced Recovery Project Permit No.:			
Entire Project: Yes No	County:		
Number of Injection Wells**	Production Zone(s):		
Field Name:			
** Side Two Must Be Completed.	Injection Zone(s):		
Surface Pit Permit No.:(API No. if Drill Pit, WO or Haul)	feet from N / S Line of Section feet from E / W Line of Section		
Type of Pit: Emergency Burn Settling	Haul-Off Workover Drilling		
Past Operator's License No	Contact Person:		
Past Operator's Name & Address:	Phone:		
	Date:		
	Signature:		
New Operator's License No.	Contact Person:		
New Operator's Name & Address:	Phone:		
	Oil / Gas Purchaser:		
	Date:		
Title:	Signature:		
	n authorization, surface pit permit # has been n Commission. This acknowledgment of transfer pertains to Kansas Corporation e above injection well(s) or pit permit.		
is acknowledged as	is acknowledged as		
the new operator and may continue to inject fluids as authorized by	the new operator of the above named lease containing the surface pit		
Permit No.: Recommended action:	permitted by No.:		
	Date:		
Date: Authorized Signature	Date: Authorized Signature		
DISTRICT EPR	PRODUCTION UIC		

Side Two

Must Be Filed For All Wells

* Lease Name: _			* Location:		
Well No.	API No. (YR DRLD/PRE '67)	Footage from Secti (i.e. FSL = Feet from S		Type of Well (Oil/Gas/INJ/WSW)	Well Status (PROD/TA'D/Abandoned)
		<i>Circle</i> FSL/FNL	<i>Circle</i> FEL/FWL		
		FSL/FNL	FEL/FWL		
		FSL/FNL	FEL/FWL		
		FSL/FNL	FEL/FWL		
		FSL/FNL	FEL/FWL		
		FSL/FNL	FEL/FWL		
		FSL/FNL	FEL/FWL		
		FSL/FNL	FEL/FWL		
		FSL/FNL	FEL/FWL		
		FSL/FNL	FEL/FWL		
		FSL/FNL	FEL/FWL		
		FSL/FNL	FEL/FWL		
		FSL/FNL	FEL/FWL		
		FSL/FNL	FEL/FWL		
		FSL/FNL	FEL/FWL		
		FSL/FNL	FEL/FWL		
		FSL/FNL	FEL/FWL		
		FSL/FNL	FEL/FWL		
		FSL/FNL	FEL/FWL		
		FSL/FNL	FEL/FWL		
		FSL/FNL	FEL/FWL		

A separate sheet may be attached if necessary

* When transferring a unit which consists of more than one lease please file a separate side two for each lease. If a lease covers more than one section please indicate which section each well is located.

KOLAR Document ID: 1489217

KANSAS CORPORATION COMMISSION OIL & GAS CONSERVATION DIVISION

CERTIFICATION OF COMPLIANCE WITH THE KANSAS SURFACE OWNER NOTIFICATION ACT

Form KSONA-
July 2014
Form Must Be Typed
Form must be Signed
All blanks must be Filled

This form must be submitted with all Forms C-1 (Notice of Intent to Drill); CB-1 (Cathodic Protection Borehole Intent); T-1 (Request for Change of Operator Transfer of Injection or Surface Pit Permit); and CP-1 (Well Plugging Application). Any such form submitted without an accompanying Form KSONA-1 will be returned.

Select the corresponding form being filed: C-1 (Intent) CB-1 (Cathodic Protection Borehole Intent) T-1 (Transfer) CP-1 (Plugging Application)

OPERATOR: License #	Well Location:		
Name:			
Address 1:	County:		
Address 2:	Lease Name: Well #:		
City: State: Zip:+	If filing a Form T-1 for multiple wells on a lease, enter the legal description of		
Contact Person:	the lease below:		
Phone: () Fax: ()			
Email Address:			
Surface Owner Information:			
Name:	When filing a Form T-1 involving multiple surface owners, attach an additional		
Address 1:	sheet listing all of the information to the left for each surface owner. Surface owner information can be found in the records of the register of deeds for the		
Address 2:	county, and in the real estate property tax records of the county treasurer.		
City: State: Zip:+			

If this form is being submitted with a Form C-1 (Intent) or CB-1 (Cathodic Protection Borehole Intent), you must supply the surface owners and the KCC with a plat showing the predicted locations of lease roads, tank batteries, pipelines, and electrical lines. The locations shown on the plat are preliminary non-binding estimates. The locations may be entered on the Form C-1 plat, Form CB-1 plat, or a separate plat may be submitted.

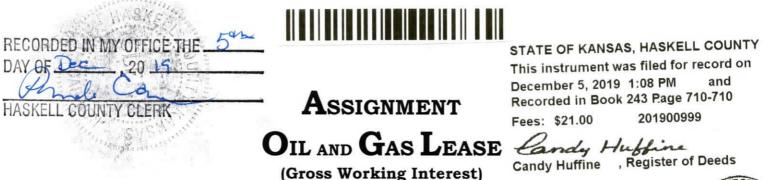
Select one of the following:

- I certify that, pursuant to the Kansas Surface Owner Notice Act (House Bill 2032), I have provided the following to the surface owner(s) of the land upon which the subject well is or will be located: 1) a copy of the Form C-1, Form CB-1, Form T-1, or Form CP-1 that I am filing in connection with this form; 2) if the form being filed is a Form C-1 or Form CB-1, the plat(s) required by this form; and 3) my operator name, address, phone number, fax, and email address.
- I have not provided this information to the surface owner(s). I acknowledge that, because I have not provided this information, the KCC will be required to send this information to the surface owner(s). To mitigate the additional cost of the KCC performing this task, I acknowledge that I must provide the name and address of the surface owner by filling out the top section of this form and that I am being charged a \$30.00 handling fee, payable to the KCC, which is enclosed with this form.

If choosing the second option, submit payment of the \$30.00 handling fee with this form. If the fee is not received with this form, the KSONA-1 form and the associated Form C-1, Form CB-1, Form T-1, or Form CP-1 will be returned.

I hereby certify that the statements made herein are true and correct to the best of my knowledge and belief.

Date: ______ Signature of Operator or Agent: ______



KNOW ALL MEN BY THESE PRESENTS:

SEAL

This Assignment, Conveyance, and Bill of Sale is made between, **Western** Land & Cattle Co. Inc., Copeland, KS, as Assignor, for and in consideration of \$10 or more, the receipt whereof is hereby acknowledged, does hereby sell, assign, transfer, convey, and set over as follows unto **Western Farms, Inc.** of Copeland KS, as Assignee(s), all right, title, and interest, in and to the oil and gas leases, and Operations, described below, insofar as said leases cover the following described lands in the **County of Haskell**, State of Kansas, towit: (inadvertently omitted on prior assignment Book 243, Page 303-304)

LEASE:	MCGEHEE LEASE
LESSOR:	JOHN BOYLAN, ET UX.
LESSEE:	M J INGRAM
DATE:	AUGUST 28, 1973
RECORDING:	BOOK 55 PAGE 293
DESCRIPTION:	SW/4 SECTION 28-T28S-R31W, HASKELL COUNTY, KS

LESSOR:	ARTA M BL	ACK, S	SINGLE
LESSEE:	BMG, INC.		
DATE:	DECEMBER	20, 200	05
RECORDING:	BOOK	55	PAGE 614
DESCRIPTION:	NW/4 SECT	ION 2	8-T28S-R31W, HASKELL COUNTY, KS

Together with the rights incident thereto and the personal property thereon, appurtenant thereto, or used or obtained in connection therewith. This assignment is made without warranty of title, either express or implied.

December This the EXECUTED day of November, 2019. Western Land & Cattle Co. Inc.

STATE OF KANSAS)) SS COUNTY OF HASKELL)

Before me, the undersigned, a Notary Public, within and for said County and State, on this <u>4</u> day of <u>December</u>, 2019, personally appeared <u>restan Witners</u>, to me personally known to be the identical person who executed the within and foregoing instrument and acknowledged to me that he executed the same as his free and voluntary act and deed for the uses and purposes therein set forth.

IN WITNESS WHEREOF, I have hereunto set my hand and official seal the day and year last above written. (SEAL)

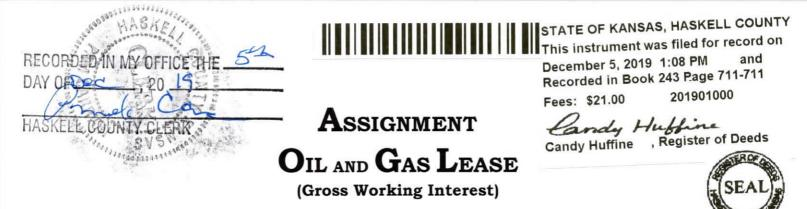
My commission expires



Julie Jones Signature of Notary Public

- Jenes he

Printed Name of Notary Public



KNOW ALL MEN BY THESE PRESENTS:

This Assignment, Conveyance, and Bill of Sale is made between, **Western Ranches, Inc.**, Copeland, KS, as Assignor, for and in consideration of \$10 or more, the receipt whereof is hereby acknowledged, does hereby sell, assign, transfer, convey, and set over as follows unto **Western Farms, Inc.** of Copeland KS, as Assignee(s), all right, title, and interest, in and to the oil and gas leases, and Operations, described below, insofar as said leases cover the following described lands in the **County of Haskell**, State of Kansas, towit: (inadvertently omitted on prior assignment Book 243, Page 305-306)

LEASE:	MCGEHEE LEASE
LESSOR:	JOHN BOYLAN, ET UX.
LESSEE:	M J INGRAM
DATE:	AUGUST 28, 1973
RECORDING:	BOOK 55 PAGE 293
DESCRIPTION:	SW/4 SECTION 28-T28S-R31W, HASKELL COUNTY, KS

LESSOR:	ARTA M BLACK, SINGLE
LESSEE:	BMG, INC.
DATE:	DECEMBER 20, 2005
RECORDING:	BOOK 55 PAGE 614
DESCRIPTION:	NW/4 SECTION 28-T28S-R31W, HASKELL COUNTY, KS

Together with the rights incident thereto and the personal property thereon, appurtenant thereto, or used or obtained in connection therewith. This assignment is made without warranty of title, either express or implied.

EXECUTED, This the awurde

Western Ranches, Inc.

STATE OF KANSAS) FINNEY) SS COUNTY OF HASKELL)

day of December, 2019.

Western Ranches, Inc.

Before me, the undersigned, a Notary Public, within and for said County and State, on this <u>4th</u> day of December, 2019, personally appeared <u>Lawrence + Diva withers</u>, to me personally known to be the identical person who executed the within and foregoing instrument and acknowledged to me that he executed the same as his free and voluntary act and deed for the uses and purposes therein set forth.

IN WITNESS WHEREOF, I have hereunto set my hand and official seal the day and year last above written. (SEAL)

My commission expi	ies
NOTARY	JULIE JONES My Appointment Expires December 15, 2022

EMBA Signature of Notary Public

Ju e Jones Printed Name of Notary Public

LESSEE: LAWRENCE WITHERS DATE: DECEMBER 20, 2005 RECORDING: BOOK PAGE DESCRIPTION: SE/4 SECTION 10-T28S-R31W, HASKELL COUNTY, KS

LESSOR: WESTERN FARMS, INC. LESSEE: LAWRENCE WITHERS DATE: NOVEMBER 20, 1983 RECORDING: BOOK PAGE DESCRIPTION: SW/4 SECTION 15-T28S-R31W, HASKELL COUNTY, KS

Together with the rights incident thereto and the personal property thereon, appurtenant thereto, or used or obtained in connection therewith. This assignment is made without warranty of title, either express or implied.

EXECUTED, This the $15\frac{4}{5}$ day of October, 2019. daunuce there Western Ranches, Inc. (Officer)

STATE OF KANSAS)) SS COUNTY OF HASKELL)


Before me, the undersigned, a Notary Public, within and for said County and State, on this <u>15</u> day of October, 2019, personally appeared <u>Aurence 4 Diva Witheo</u>, to me personally known to be the identical person who executed the within and foregoing instrument and acknowledged to me that he executed the same as his free and voluntary act and deed for the uses and purposes therein set forth.

IN WITNESS WHEREOF, I have hereunto set my hand and official seal the day and year last above written.

(SEAL)

BECKY GRAYBILL Notary Public - State of Kansas My Appt. Expires 8-25-2022

8-25-2022 My commission expires



STATE OF KANSAS, HASKELL COUNTY This instrument was filed for record on October 16, 2019 11:13 AM and Recorded in Book 243 Page 305-306 Fees: \$38.00 201900871



of Notary Public

Printed Name of Notary Public

		100	870 8	11113	
				Por pl	th
LC	Doto	MYOFF	ILE TH	E /6	
AY OF	0070	Sen 20	19		
9	rals	Un.	101/ 11	- Ali	
- JAL	Lu auto	121.47	1000	a survey of	
0	re		1000 1000	and the second s	

Candy Huffine Candy Huffine , Register of Deeds

ASSIGNMENT OIL AND GAS LEASE (Gross Working Interest)

KNOW ALL MEN BY THESE PRESENTS:

This Assignment, Conveyance, and Bill of Sale is made between, **Western Ranches, Inc.**, Copeland, KS, as Assignor, for and in consideration of \$10 or more, the receipt whereof is hereby acknowledged, does hereby sell, assign, transfer, convey, and set over as follows unto **Western Farms, Inc.** of Copeland KS, as Assignee(s), all right, title, and interest, in and to the oil and gas leases, and Operations, described below, insofar as said leases cover the following described lands in the **County of Haskell**, State of Kansas, towit:

Lease Name:	Curtis Koehn #1-21
LESSOR:	LARRY UNRUH AND RACHEL UNRUH
LESSEE:	D W JOHNSON
DATE:	NOVEMBER 10, 1983
RECORDING:	BOOK PAGE
DESCRIPTION:	NW/4 SECTION 21-T28S-R31W, HASKELL COUNTY, KS
LESSOR:	CURTIS KOEHN AND CAROL KOEHN
LESSEE:	LEWIS, HIPPLE, & ASSOC. (PETRO-LEWIS)
DATE:	NOVEMBER 23, 1981
RECORDING:	BOOK 76 PAGE 57
DESCRIPTION:	SW/4 SECTION 21-T28S-R31W, HASKELL COUNTY, KS
LESSOR:	LAWRENCE WITHERS AND ESTHER WITHERS
LESSEE:	LAWRENCE WITHERS
DATE:	NOVEMBER 20, 1983
RECORDING:	BOOK PAGE
DESCRIPTION:	NE/4 SECTION 22-T28S-R31W, HASKELL COUNTY, KS
LESSOR:	WESTERN RANCHES, INC.
LESSEE:	LAWRENCE WITHERS
DATE:	NOVEMBER 20, 1983
RECORDING:	BOOK PAGE
DESCRIPTION:	SE/4 SECTION 22-T28S-R31W, HASKELL COUNTY, KS
LEASE:	MCGEHEE LEASE
LESSOR:	ALICE ELIZABETH MCGEHEE ET VIR
DATE:	AUGUST 13, 1973
LESSEE:	B. M. INGRAM
RECORDED:	BOOK 55 PAGE 296
DESCRIPTION:	E/2 SECTION 28-28W-31W, HASKELL COUNTY, KS
LEASE:	WESTERN FARMS #2
LESSOR:	WESTERN FARMS, INC.
LESSEE:	LAWRENCE WITHERS
DATE:	NOVEMBER 20, 1983
RECORDING:	BOOK PAGE
DESCRIPTION:	E/2 SECTION 03-T28S-R31W, HASKELL COUNTY, KS

LESSOR: LAWRENCE WITHERS AND ESTHER WITHERS