KOLAR Document ID: 1638809

OIL & GAS CONSE	ATION COMMISSION ERVATION DIVISION INCE OF OPERATOR		
TRANSFER OF INJECTION	NGE OF OPERATOR All blanks must be Filled I OR SURFACE PIT PERMIT vith the Kansas Surface Owner Notification Act,		
Check applicable boxes: MUST be submit	ted with this form.		
Oil Lease: No. of Oil Wells**	Effective Date of Transfer:		
Gas Lease: No. of Gas Wells**	KS Dept of Revenue Lease No.:		
Gas Gathering System:	Lease Name:		
Saltwater Disposal Well - Permit No.:			
Spot Location: feet from N / S Line			
feet from E / W Line	Legal Description of Lease:		
Enhanced Recovery Project Permit No.:			
Entire Project: Yes No	County:		
Number of Injection Wells**	Production Zone(s):		
Field Name:	Injection Zone(s):		
** Side Two Must Be Completed.			
Surface Pit Permit No.:(API No. if Drill Pit, WO or Haul)	feet from N / S Line of Section		
Type of Pit: Emergency Burn Settling	Haul-Off Workover Drilling		
Past Operator's License No.	Contact Person:		
Past Operator's Name & Address:	Phone:		
	Date:		
Title:	Signature:		
New Operator's License No	Contact Person:		
New Operator's Name & Address:	Phone:		
	Oil / Gas Purchaser:		
New Operator's Email:			
	Date:		
Title:	Signature:		
	authorization, surface pit permit # has been Commission. This acknowledgment of transfer pertains to Kansas Corporation above injection well(s) or pit permit.		
is acknowledged as	is acknowledged as		
the new operator and may continue to inject fluids as authorized by	the new operator of the above named lease containing the surface pit		
Permit No.: Recommended action:	permitted by No.:		
Date:	Date:		
Authorized Signature	Autionized Signature		
DISTRICT EPR F	PRODUCTION UIC		

Side Two

Must Be Filed For All Wells

* Lease Name: * Location:					
Well No.	API No. (YR DRLD/PRE '67)	Footage from Section Line (i.e. FSL = Feet from South Line)		Type of Well (Oil/Gas/INJ/WSW)	Well Status (PROD/TA'D/Abandoned)
		<i>Circle:</i> FSL/FNL	<i>Circle:</i> FEL/FWL		
		FSL/FNL	FEL/FWL		
		FSL/FNL	FEL/FWL		
		FSL/FNL	FEL/FWL		
		FSL/FNL	FEL/FWL		
		FSL/FNL	FEL/FWL		
		FSL/FNL	FEL/FWL		
		FSL/FNL	FEL/FWL		
		FSL/FNL	FEL/FWL		
		FSL/FNL	FEL/FWL		
		FSL/FNL	FEL/FWL		
		FSL/FNL	FEL/FWL		
		FSL/FNL	FEL/FWL		
		FSL/FNL	FEL/FWL _		
		FSL/FNL	FEL/FWL		
		FSL/FNL	FEL/FWL _		
		FSL/FNL	FEL/FWL		
		FSL/FNL	FEL/FWL		
		FSL/FNL	FEL/FWL		
		FSL/FNL	FEL/FWL		
		FSL/FNL	FEL/FWL		
		FSL/FNL	FEL/FWL		
		FSL/FNL	FEL/FWL _		
		FSL/FNL	FEL/FWL		

A separate sheet may be attached if necessary.

* When transferring a unit which consists of more than one lease please file a separate side two for each lease. If a lease covers more than one section please indicate which section each well is located.

KOLAR Document ID: 1638809

KANSAS CORPORATION COMMISSION OIL & GAS CONSERVATION DIVISION

CERTIFICATION OF COMPLIANCE WITH THE KANSAS SURFACE OWNER NOTIFICATION ACT

Form KSONA-
July 202
Form Must Be Typed
Form must be Signed
All blanks must be Filled

This form must be submitted with all Forms C-1 (Notice of Intent to Drill); CB-1 (Cathodic Protection Borehole Intent); T-1 (Request for Change of Operator Transfer of Injection or Surface Pit Permit); and CP-1 (Well Plugging Application). Any such form submitted without an accompanying Form KSONA-1 will be returned.

Select the corresponding form being filed: C-1 (Intent) CB-1 (Cathodic Protection Borehole Intent) T-1 (Transfer) CP-1 (Plugging Application)

OPERATOR: License #	Well Location:		
Name:			
Address 1:	County:		
Address 2:	Lease Name: Well #:		
City: Zip: Contact Person:	If filing a Form T-1 for multiple wells on a lease, enter the legal description o the lease below:		
Phone: () Fax: ()			
Email Address:			
Surface Owner Information:			
Name:	When filing a Form T-1 involving multiple surface owners, attach an additional sheet listing all of the information to the left for each surface owner. Surface owner information can be found in the records of the register of deeds for the county, and in the real estate property tax records of the county treasurer.		
Address 1:			
Address 2:			
City: State: Zip:+			

If this form is being submitted with a Form C-1 (Intent) or CB-1 (Cathodic Protection Borehole Intent), you must supply the surface owners and the KCC with a plat showing the predicted locations of lease roads, tank batteries, pipelines, and electrical lines. The locations shown on the plat are preliminary non-binding estimates. The locations may be entered on the Form C-1 plat, Form CB-1 plat, or a separate plat may be submitted.

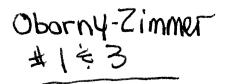
Select one of the following:


- □ I certify that, pursuant to the Kansas Surface Owner Notice Act (see Chapter 55 of the Kansas Statutes Annotated), I have provided the following to the surface owner(s) of the land upon which the subject well is or will be located: 1) a copy of the Form C-1, Form CB-1, Form T-1, or Form CP-1 that I am filing in connection with this form; 2) if the form being filed is a Form C-1 or Form CB-1, the plat(s) required by this form; and 3) my operator name, address, phone number, fax, and email address.
- □ I have not provided this information to the surface owner(s). I acknowledge that, because I have not provided this information, the KCC will be required to send this information to the surface owner(s). To mitigate the additional cost of the KCC performing this task, I acknowledge that I must provide the name and address of the surface owner by filling out the top section of this form and that I am being charged a \$30.00 handling fee, payable to the KCC, which is enclosed with this form.

If choosing the second option, submit payment of the \$30.00 handling fee with this form. If the fee is not received with this form, the KSONA-1 form and the associated Form C-1, Form CB-1, Form T-1, or Form CP-1 will be returned.

I hereby certify that the statements made herein are true and correct to the best of my knowledge and belief.

Date: ______ Signature of Operator or Agent: ______





ASSIGNMENT OF OIL AND GAS LEASE

KNOW ALL MEN BY THESE PRESENTS:

That the undersigned,

Jason Dinges dba J & D Investments

hereinafter called Assignor(s), for and in consideration of One Dollar (\$1.00) the receipt of which is hereby acknowledged, do hereby sell, assign, transfer and set over unto the following named party all of the Assignors' working interest:

HG Holdings, LLC

hereinafter called Assignee, in the following Oil and Gas Lease dated January 27, 2006, executed by Oborny Farms, LLC, (Lessor) to, VJI Natural Resources, Inc., (Lessee), recorded in Book Misc 148, page 245, insofar as said lease covers the following described real estate, situated in Rush County:

Oborny-Zimmer #1 & 3 Lease

West Half of the Southwest Quarter (W/2, SW/4) of Section Thirty (30), Township Eighteen (18) South, Range Seventeen (17) West of the 6^{th} P.M., Rush County, Kansas

together with the rights incident thereto and personal property thereon, appurtenant thereto, or used or obtained in connection therewith.

SUBJECT to overriding royalty interests as appear of record, together with the rights incident thereto and personal property thereon, appurtenant thereto, or used or obtained in connection therewith.

This Assignment is made without any warranty including warranty of title, merchantability or fitness for a particular purpose. The equipment being transferred herein pursuant to the terms of this agreement is transferred in its current condition "WHERE IS AND AS IS".

In connection with this assignment, Assignee agrees that it will properly plug, abandon and clean up the oil and gas lease consistent with the terms of the oil and gas lease and the rules and regulations of the Kansas Corporation Commission at such time as it is required to do so.

This assignment shall be effective as of the 1st day of April, 2022.

Oborny-Zimmer EXECUTED, this _____ day of April___, 2022.

Jacon Dinges, owner J & D Investments

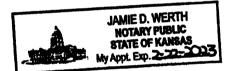
STATE OF KANSAS) COUNTY OF <u>EII'S</u>)

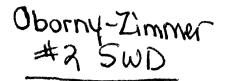
Before me, the undersigned, a Notary Public, within and for said County and State, on this day of <u>April</u>, 2022 personally appeared Jason Dinges, owner, dba J & D Investments, to me personally known to be the identical person(s) who executed the within and foregoing instrument and acknowledged to me that they executed the same as their free and voluntary act and deed for the uses and purposes therein set forth.


IN WITNESS WHEREOF, I have hereunto set my hand and official seal the day and year last above written.

My commission expires:

Omie Owerth







ASSIGNMENT OF OIL AND GAS LEASE

KNOW ALL MEN BY THESE PRESENTS:

That the undersigned,

Jason Dinges dba VJI Natural Resources

hereinafter called Assignor(s), for and in consideration of One Dollar (\$1.00) the receipt of which is hereby acknowledged, do hereby sell, assign, transfer and set over unto the following named party all of the Assignors' working interest:

HG Holdings, LLC

hereinafter called Assignee, in the following Oil and Gas Lease dated January 27, 2006, executed by Oborny Farms, LLC, (Lessor) to, VJI Natural Resources, Inc., (Lessee), recorded in Book Misc 148, page 245, insofar as said lease covers the following described real estate, situated in Rush County:

Oborny-Zimmer #2 - SWD

Northwest Quarter of the Northwest Quarter of the Northwest Quarter (NW, NW, NW) of Section Thirty (30), Township Eighteen (18) South, Range Seventeen (17) West of the 6th P.M., Rush County, Kansas

together with the rights incident thereto and personal property thereon, appurtenant thereto, or used or obtained in connection therewith.

SUBJECT to overriding royalty interests as appear of record, together with the rights incident thereto and personal property thereon, appurtenant thereto, or used or obtained in connection therewith.

This Assignment is made without any warranty including warranty of title, merchantability or fitness for a particular purpose. The equipment being transferred herein pursuant to the terms of this agreement is transferred in its current condition "WHERE IS AND AS IS".

In connection with this assignment, Assignee agrees that it will properly plug, abandon and clean up the oil and gas lease consistent with the terms of the oil and gas lease and the rules and regulations of the Kansas Corporation Commission at such time as it is required to do so.

This assignment shall be effective as of the 1st day of April, 2022.

Oborny. Zimmer #2 - SWD

EXECUTED, this <u>1st</u> day of <u>April</u>, 2022.

Dunger

Jason Dinges, Managing Member VJI Natural Resources - EHM a/k/a VJI Natural Gas, LLC.

STATE OF KANSAS COUNTY OF E1(5) (ss:

Before me, the undersigned, a Notary Public, within and for said County and State, on this 151 day of ADril, 2022 personally appeared Jason Dinges, owner, dba J & D Investments, to me personally known to be the identical person(s) who executed the within and foregoing instrument and acknowledged to me that they executed the same as their free and voluntary act and deed for the uses and purposes therein set forth.

IN WITNESS WHEREOF, I have hereunto set my hand and official seal the day and year last above written.

My commission expires:

Jamie D Werth

JAMIE D. WERTH NOTARY PUBLIC STATE OF KAN WY ADDL EXP. 2