## KOLAR Document ID: 1735267

	ATION COMMISSION Form T-1 April 2019 RVATION DIVISION Form must be Typed			
TRANSFER OF INJECTION	NGE OF OPERATOR All blanks must be Signed All blanks must be Filled OR SURFACE PIT PERMIT ith the Kansas Surface Owner Notification Act,			
	ted with this form.			
Oil Lease: No. of Oil Wells**	Effective Date of Transfer:			
Gas Lease: No. of Gas Wells**	KS Dept of Revenue Lease No.:			
Gas Gathering System:				
Saltwater Disposal Well - Permit No.:	Lease Name:			
Spot Location:        feet from         N /S         Line          feet from         E /W         Line				
Enhanced Recovery Project Permit No.:				
Entire Project: Yes No	County:			
Number of Injection Wells**	Production Zone(s):			
Field Name:				
** Side Two Must Be Completed.	Injection Zone(s):			
Surface Pit Permit No.:	feet from N / S Line of Section feet from E / W Line of Section Haul-Off Workover Drilling			
Past Operator's License No	Contact Person:			
Past Operator's Name & Address:	Phone:			
	Date:			
Title:	Signature:			
New Operator's License No	Contact Person:			
New Operator's Name & Address:	Phone:			
	Oil / Gas Purchaser:			
New Operator's Email:	Date:			
Title:	Signature:			
<b>Acknowledgment of Transfer:</b> The above request for transfer of injection noted, approved and duly recorded in the records of the Kansas Corporation C Commission records only and does not convey any ownership interest in the a				
is acknowledged as	is acknowledged as			
the new operator and may continue to inject fluids as authorized by Permit No.: Recommended action:	the new operator of the above named lease containing the surface pit permitted by No.:			
Date:	Date:			
Authorized Signature	Authorized Signature			
DISTRICT EPR F	PRODUCTION UIC			

Side Two

#### Must Be Filed For All Wells

* Lease Name: * Location:					
Well No.	API No. (YR DRLD/PRE '67)	Footage from Section Line (i.e. FSL = Feet from South Line)		Type of Well (Oil/Gas/INJ/WSW)	Well Status (PROD/TA'D/Abandoned)
		<i>Circle:</i> FSL/FNL	<i>Circle:</i> FEL/FWL		
		FSL/FNL	FEL/FWL		
		FSL/FNL	FEL/FWL		
		FSL/FNL	FEL/FWL		
		FSL/FNL	FEL/FWL		
		FSL/FNL	FEL/FWL		
		FSL/FNL	FEL/FWL		
		FSL/FNL	FEL/FWL		
		FSL/FNL	FEL/FWL		
		FSL/FNL	FEL/FWL		
		FSL/FNL	FEL/FWL		
		FSL/FNL	FEL/FWL		
		FSL/FNL	FEL/FWL		
		FSL/FNL	FEL/FWL _		
		FSL/FNL	FEL/FWL		
		FSL/FNL	FEL/FWL _		
		FSL/FNL	FEL/FWL		
		FSL/FNL	FEL/FWL		
		FSL/FNL	FEL/FWL		
		FSL/FNL	FEL/FWL		
		FSL/FNL	FEL/FWL		
		FSL/FNL	FEL/FWL		
		FSL/FNL	FEL/FWL _		
		FSL/FNL	FEL/FWL		

A separate sheet may be attached if necessary.

\* When transferring a unit which consists of more than one lease please file a separate side two for each lease. If a lease covers more than one section please indicate which section each well is located.

## KOLAR Document ID: 1735267

### KANSAS CORPORATION COMMISSION OIL & GAS CONSERVATION DIVISION

# CERTIFICATION OF COMPLIANCE WITH THE KANSAS SURFACE OWNER NOTIFICATION ACT

This form must be submitted with all Forms C-1 (Notice of Intent to Drill); CB-1 (Cathodic Protection Borehole Intent); T-1 (Request for Change of Operator Transfer of Injection or Surface Pit Permit); and CP-1 (Well Plugging Application). Any such form submitted without an accompanying Form KSONA-1 will be returned.

Select the corresponding form being filed: C-1 (Intent) CB-1 (Cathodic Protection Borehole Intent) T-1 (Transfer) CP-1 (Plugging Application)

OPERATOR: License #	Well Location:		
Name:			
Address 1:	County:		
Address 2:	Lease Name: Well #:		
City:          Zip:            Contact Person:	If filing a Form T-1 for multiple wells on a lease, enter the legal description o the lease below:		
Phone: ( ) Fax: ( )			
Email Address:			
Surface Owner Information:			
Name:	When filing a Form T-1 involving multiple surface owners, attach an additional sheet listing all of the information to the left for each surface owner. Surface owner information can be found in the records of the register of deeds for the county, and in the real estate property tax records of the county treasurer.		
Address 1:			
Address 2:			
City: State: Zip:+			

If this form is being submitted with a Form C-1 (Intent) or CB-1 (Cathodic Protection Borehole Intent), you must supply the surface owners and the KCC with a plat showing the predicted locations of lease roads, tank batteries, pipelines, and electrical lines. The locations shown on the plat are preliminary non-binding estimates. The locations may be entered on the Form C-1 plat, Form CB-1 plat, or a separate plat may be submitted.

#### Select one of the following:

- □ I certify that, pursuant to the Kansas Surface Owner Notice Act (see Chapter 55 of the Kansas Statutes Annotated), I have provided the following to the surface owner(s) of the land upon which the subject well is or will be located: 1) a copy of the Form C-1, Form CB-1, Form T-1, or Form CP-1 that I am filing in connection with this form; 2) if the form being filed is a Form C-1 or Form CB-1, the plat(s) required by this form; and 3) my operator name, address, phone number, fax, and email address.
- □ I have not provided this information to the surface owner(s). I acknowledge that, because I have not provided this information, the KCC will be required to send this information to the surface owner(s). To mitigate the additional cost of the KCC performing this task, I acknowledge that I must provide the name and address of the surface owner by filling out the top section of this form and that I am being charged a \$30.00 handling fee, payable to the KCC, which is enclosed with this form.

If choosing the second option, submit payment of the \$30.00 handling fee with this form. If the fee is not received with this form, the KSONA-1 form and the associated Form C-1, Form CB-1, Form T-1, or Form CP-1 will be returned.

I hereby certify that the statements made herein are true and correct to the best of my knowledge and belief.

Date: \_\_\_\_\_\_ Signature of Operator or Agent: \_\_\_\_\_\_

Book: 2023 Page: 7635 Page#2

# Exhibit A

The aforementioned assignment shall be subject to the following terms ands conditions to wit:


1. Assignee shall file an oil payment of 25% of all oil produced out of


- the working interest ownership. The crude purchaser shall be responsible for the normal monthly sending out of this payment. This 25% oil payment will be paid to assignor until the sum of \$70,000.00 dollars is paid.
- 2. Assignee shall also allow assignor to continue to receive full income from the SWD agreement with Darrah Oil until such time that the full payment of this contract shall be fulfilled.
- 3. At the time of full payment of this contract, Assignor shall release the oil payment from the crude purchaser, as well as the SWD contract from Darrah, back to the assignee.
- Assignee agrees to maintain disposal well operations throughout the term of this contract
- 5. Assignor reserves the right to pay the \$70,000.00, early if

possible. This note will also become fully due at a date no longer than 48 months from the signing of this agreement.

<del>er</del>, 2023 Witness our hands this

ſoḥ'n Brickley Blessed Eight/nv.





**RTN: Blessed 8 Investments** PO Box 107 El Dorado, KS 67042

# ASSIGNMENT OF OIL AND GAS LEASES

## KNOW ALL MEN BY THESE PRESENTS:

The undersigned, Craylor, LLC, hereinafter referred to as Assignor, for valuable consideration, the receipt of which is hereby acknowledged, does hereby assign unto the JOHN BRICKLEY AND CHRISTINE BRICKLEY REVOCABLE TRUST, Dated November 7, 2022, hereinafter referred to as Assignee, all of the Assignor's right title and working and royalty interests in the following Oil and Gas Lease:

## **Brewer Lease:**

The Northwest Quarter (NW/4) of Section 33 Township 26 South Range 6 East and containing 160 acres more Or less in Butler County, Kansas.

Originally dated March 1, 1961 from R.S. Brewer & Esther N. Brewer, his wife, to E.H. Adair Book 244 at page 418, Records of Butler County, Kansas (KDOR # 101788)

together with the rights incident thereto and like undivided interests in the personal property located thereon, appurtenant thereto, or used or obtained in connection with the development and operations thereof.

The interest in the above leases assigned hereunder is subject to all the terms and provisions of said lease and its proportionate parts of all burdens contained therein.

This Assignment is made subject to and shall bear its proportionate part of any and all overriding royalty interests of record.

This Assignment is made without warranty of title, either expressed or implied.

Assignor herein hereby directs any purchaser of oil and/or gas to make direct payment to Assignee herein without further execution of transfer orders or division orders by said Assignor. See attached exhibit A.

This Assignment shall be effective as of October 4, 2023 at 12:00am.


Executed this Ath day of October, 2023.

1 Kay Taylor/on behalf of Graylor, LLC

STATE OF Kansas SS COUNTY OF Batter

yth day of October On this , 2023 before me, the undersigned, a Notary Public, in and for the County and State aforesaid, personally appeared Kay Taylor, on behalf of Craylor, LLC, to me known to be the identical persons who subscribed their names to the foregoing instrument and acknowledged to me that they executed the same as their free and voluntary act and deed for the uses and purposes therein set forth.

Given under my hand and seal of office the day and year last above written.





BUILER COUNTY, ES REASTER OF DEEDS Jacque Roberts Book: 2023 Page: 7635 Receipt #: 180723 'Total Fees: \$38.00 Pages Recorded: 2

by: Augus Augus-

Date Recorded: 10/13/2023 11:54:44 AM

