# KOLAR Document ID: 1781897

	RATION COMMISSION Form T- April 2019 SERVATION DIVISION Form must be Typed Form must be Signed				
TRANSFER OF INJECTION Form KSONA-1, Certification of Compliance	ANGE OF OPERATOR All blanks must be Filled N OR SURFACE PIT PERMIT with the Kansas Surface Owner Notification Act,				
Check applicable boxes: MUST be submi	tted with this form.				
Oil Lease: No. of Oil Wells**	Effective Date of Transfer:				
Gas Lease: No. of Gas Wells**	KS Dept of Revenue Lease No.:				
Gas Gathering System:	Lease Name:				
Saltwater Disposal Well - Permit No.:					
Spot Location:feet from N / S Line feet from E / W Line					
Enhanced Recovery Project Permit No.:					
Entire Project: Yes No	County:				
Number of Injection Wells**					
Field Name:	Production Zone(s):				
** Side Two Must Be Completed.	Injection Zone(s):				
Surface Pit Permit No.:(API No. if Drill Pit, WO or Haul)	feet from N / S Line of Section				
Type of Pit: Emergency Burn Settling	Haul-Off Workover Drilling				
Past Operator's License No	Contact Person:				
Past Operator's Name & Address:	Phone:				
	Date:				
Title:	Signature:				
New Operator's License No	Contact Person:				
New Operator's Name & Address:	Phone:				
	Oil / Gas Purchaser:				
New Operator's Email:	Date:				
Title:	Signature:				
	authorization, surface pit permit # has been Commission. This acknowledgment of transfer pertains to Kansas Corporation above injection well(s) or pit permit.				
is acknowledged as	is acknowledged as				
the new operator and may continue to inject fluids as authorized by Permit No.: Recommended action:	the new operator of the above named lease containing the surface pit permitted by No.:				
Date: Authorized Signature	Date: Authorized Signature				
DISTRICT EPR	PRODUCTION UIC				

Side Two

### Must Be Filed For All Wells

* Lease Name: _			* Location:				
Well No.	API No. (YR DRLD/PRE '67)	Footage from Sec (i.e. FSL = Feet from		Type of Well (Oil/Gas/INJ/WSW)	Well Status (PROD/TA'D/Abandoned)		
		<i>Circle:</i> FSL/FNL	<i>Circle:</i> FEL/FWL				
		FSL/FNL	FEL/FWL				
		FSL/FNL	FEL/FWL				
		FSL/FNL	FEL/FWL				
		FSL/FNL	FEL/FWL				
		FSL/FNL	FEL/FWL				
		FSL/FNL	FEL/FWL				
		FSL/FNL	FEL/FWL				
		FSL/FNL	FEL/FWL				
		FSL/FNL	FEL/FWL				
		FSL/FNL	FEL/FWL				
		FSL/FNL	FEL/FWL				
		FSL/FNL	FEL/FWL				
		FSL/FNL	FEL/FWL _				
		FSL/FNL	FEL/FWL				
		FSL/FNL	FEL/FWL				
		FSL/FNL	FEL/FWL				
		FSL/FNL	FEL/FWL				
		FSL/FNL	FEL/FWL				
		FSL/FNL	FEL/FWL				
		FSL/FNL	FEL/FWL				
		FSL/FNL	FEL/FWL				
		FSL/FNL	FEL/FWL				
		FSL/FNL	FEL/FWL				

A separate sheet may be attached if necessary.

\* When transferring a unit which consists of more than one lease please file a separate side two for each lease. If a lease covers more than one section please indicate which section each well is located.

# KOLAR Document ID: 1781897

## KANSAS CORPORATION COMMISSION OIL & GAS CONSERVATION DIVISION

# CERTIFICATION OF COMPLIANCE WITH THE KANSAS SURFACE OWNER NOTIFICATION ACT

Form KSONA-
July 202
Form Must Be Typed
Form must be Signed
All blanks must be Filled

This form must be submitted with all Forms C-1 (Notice of Intent to Drill); CB-1 (Cathodic Protection Borehole Intent); T-1 (Request for Change of Operator Transfer of Injection or Surface Pit Permit); and CP-1 (Well Plugging Application). Any such form submitted without an accompanying Form KSONA-1 will be returned.

Select the corresponding form being filed: C-1 (Intent) CB-1 (Cathodic Protection Borehole Intent) T-1 (Transfer) CP-1 (Plugging Application)

OPERATOR: License #	Well Location:
Name:	
Address 1:	County:
Address 2:	Lease Name: Well #:
City: State: Zip:+	If filing a Form T-1 for multiple wells on a lease, enter the legal description of
Contact Person:	the lease below:
Phone: ( ) Fax: ( )	
Email Address:	
Surface Owner Information:	
Name:	When filing a Form T-1 involving multiple surface owners, attach an additional
Address 1:	sheet listing all of the information to the left for each surface owner. Surface owner information can be found in the records of the register of deeds for the
Address 2:	county, and in the real estate property tax records of the county treasurer.
City: State: Zip:+	

If this form is being submitted with a Form C-1 (Intent) or CB-1 (Cathodic Protection Borehole Intent), you must supply the surface owners and the KCC with a plat showing the predicted locations of lease roads, tank batteries, pipelines, and electrical lines. The locations shown on the plat are preliminary non-binding estimates. The locations may be entered on the Form C-1 plat, Form CB-1 plat, or a separate plat may be submitted.


#### Select one of the following:

- □ I certify that, pursuant to the Kansas Surface Owner Notice Act (see Chapter 55 of the Kansas Statutes Annotated), I have provided the following to the surface owner(s) of the land upon which the subject well is or will be located: 1) a copy of the Form C-1, Form CB-1, Form T-1, or Form CP-1 that I am filing in connection with this form; 2) if the form being filed is a Form C-1 or Form CB-1, the plat(s) required by this form; and 3) my operator name, address, phone number, fax, and email address.
- □ I have not provided this information to the surface owner(s). I acknowledge that, because I have not provided this information, the KCC will be required to send this information to the surface owner(s). To mitigate the additional cost of the KCC performing this task, I acknowledge that I must provide the name and address of the surface owner by filling out the top section of this form and that I am being charged a \$30.00 handling fee, payable to the KCC, which is enclosed with this form.

If choosing the second option, submit payment of the \$30.00 handling fee with this form. If the fee is not received with this form, the KSONA-1 form and the associated Form C-1, Form CB-1, Form T-1, or Form CP-1 will be returned.

I hereby certify that the statements made herein are true and correct to the best of my knowledge and belief.

Date: \_\_\_\_\_\_ Signature of Operator or Agent: \_\_\_\_\_\_



÷

### SPACE ABOVE RESERVED FOR REGISTER OF DEEDS OFFICE RECORDING INFORMATION


**RETURN TO:** 

Mitchell T. Lyon Revocable Trust 346 S. Lulu Wichita, KS 67211

TITLE OF DOCUMENT

ASSIGNMENT OF OIL AND GAS LEASES

<u>Re-recording to fix erroneous legal description contained in Exhibit A from Section 21-8S-23W to</u> <u>Section 5-8S-23W.</u>



CK

When Recorded Return To: Mitchell T. Lyon Revocable Trust 346 S. Lulu Wichita, KS 67211

### ASSIGNMENT OF OIL AND GAS LEASES

### KNOW ALL MEN BY THESE PRESENTS:

THAT, <u>American Energy Resources Corporation by Tom Buysse, President; Bessie May</u> <u>Bonita Development, LP by Managing Partner-American Energy Resources Corporation by Tom</u> <u>Buysse, President; Fortune Ridge, LP by Managing Partner-American Energy Resources</u> <u>Corporation, Tom Buysse, President;</u> and <u>H & M Petroleum Corporation by Tom Buysse,</u> <u>President</u>, whose mailing addresses are c/o Great Plains Energy, Inc. 6121 South 58<sup>th</sup> Street, Ste., B, Lincoln, NE 68516 hereinafter referred to as "Assignor", for and in consideration of the sum of Ten Dollars (\$10.00) and other good and valuable consideration, the receipt and sufficiency of which are hereby acknowledged by Assignor, Assignor does hereby sell, transfer, assign and convey a net 100.00% working interest and an undivided net 80.0000% net revenue interest in and to the oil and gas leases described in Exhibit "A", attached hereto and by this reference made a part hereof (hereinafter referred to as the "Leases") to the following described parties (hereinafter referred to as "Assignee", whether one or more) in the respective percentages (also being undivided interests and hereinafter being referred to as "Said Interests") set forth opposite each party below:

<u>NAME</u>	·	NTAGE OF <u>NTEREST ASSIGNED</u>	 ENTAGE OF NET INTEREST ASSIGNED
The Mitchell T. Lyon Re dated February 25, 2020 346 S. Lulu Wichita, KS 67211		75.00%	60.00%
Crossfire Capital LLC P. O. Box 456 Grinnell, KS 67738		25.00%	20.00%
Total Interest		100.00%	80.00%

insofar and only insofar as the Leases cover the lands described on Exhibit "A", together with the rights incident thereto and the personal property thereon, appurtenant thereto or used or obtained in connection therewith, including but not limited to, the wells, well and leasehold equipment, wellhead equipment, tank battery fixtures, buildings, machinery, production, easements, contract rights, sales contracts, and subject to the following terms, conditions, exceptions and reservations:

- 1) Said Interests hereby assigned are subject to Assignee bearing their respective proportionate part of all royalties, overriding royalties, production payments and any other burdens on the Lease or production therefrom.
- 2) This Assignment of Oil and Gas Leases is made subject to all of the terms and provisions of the Leases and all existing assignments and agreements relating thereto.
- 3) Assignor expressly excepts and reserves any overriding royalty owned by Assignor from this assignment.
- 4) This Assignment of Oil and Gas Leases is executed and delivered without any warranties of title, either express or implied, and shall be binding upon and inure to the benefit of the personal representatives, heirs, devisees, successors and assigns of Assignor and Assignee. The provisions hereof shall be covenants running with the affected lands and leaseholds.
- 5) The personal property is being transferred "As Is", "Where Is" and "With all Faults" as of the date of this assignment, without any representation or warranty whatsoever as to its condition, fitness for and particular purpose, merchantability or any other warranty, expressed or implied. Assignee is hereby acquiring the personal property based solely upon the assignee's

305 252

own independent investigations and inspections of that property and not in reliance upon any information provided by assignors or assignors' agents or contractors.

EXECUTED on this  $235^{\circ}$  day of April, 2024, but effective as of the 1<sup>st</sup> day of May, 2024.

American Energy Resources Corporation

Buysse. President

STATE of	X MINNESOTA	)	
COUNTY of	X POPE	)	SS:

Be it remembered that on this X 23<sup>RD</sup> day of <u>April, 2024</u>, before me, the undersigned, a Notary Public, duly commissioned, in and for the county and state aforesaid, came <u>Tom Buysse</u>, <u>President</u> of <u>American</u> Energy Resources Corporation, a corporation of the State of Colorado, personally known to me to be such officer, and to be the same person who executed as such officer the foregoing instrument of writing in behalf of said corporation, and he duly acknowledged the execution of the same for himself and for said corporation for the uses and purposes therein set forth.

IN WITNESS WHEREOF, I have hereunto set my hand and official seal the day and year last above written.

My commission expires & January 31, 2029

Notary Public STACEY LYNN PEDERSON Notary Public-Minnesota My Commission Expires Jan. 31, 2029

My Commission Expires Jan. 31, 2029

Bessie May Bonita Development, LP

755L Tom Buysse, President of By:

American Energy Resources Corporation, Managing Partner

STATE of ))) COUNTY of

Be it remembered that on this 23<sup>RD</sup> day of <u>April, 2024</u>, before me, the undersigned, a Notary Public, duly commissioned, in and for the county and state aforesaid, came \_\_\_\_\_\_ Tom Buysse \_\_\_\_\_, President \_\_\_\_\_ of American Energy Resources Corporation, a corporation of the State of Colorado, as Managing Partner of Bessie May Bonita Development, LP, personally known to me to be such officer, and to be the same person who executed as such officer the foregoing instrument of writing in behalf of said corporation, and he duly acknowledged the execution of the same for himself and for said corporation for the uses and purposes therein set forth.

IN WITNESS WHEREOF, I have hereunto set my hand and official seal the day and year last above written.

SS:

My commission expires & JANUARY 31,2029

\* Hacer ary Public



305/242

305/253

Fortune Ridge, LP

By: Tom Buysse, President of

American Energy Resources Corporation, Managing Partner

\* MUNESOTA STATE of KOPE COUNTY of

Be it remembered that on this <u>x 2.3</u><sup>CD</sup> day of <u>April, 2024</u>, before me, the undersigned, a Notary Public, duly commissioned, in and for the county and state aforesaid, came <u>Tom Buysse</u>, <u>President</u> of <u>American</u> <u>Energy Resources Corporation</u>, a corporation of the State of Colorado, as <u>Managing Partner of Fortune Ridge</u>, <u>LP</u>, personally known to me to be such officer, and to be the same person who executed as such officer the foregoing instrument of writing in behalf of said corporation, and he duly acknowledged the execution of the same for <u>himself</u> and for said corporation for the uses and purposes therein set forth.

IN WITNESS WHEREOF, I have hereunto set my hand and official seal the day and year last above written.


ss:

My commission expires & JANUARY 31,2029

H & M Petroleum Corporation

Tom Buysse, President

50TA STATE of ss: COUNTY of



Be it remembered that on this <u>23</u><sup>2</sup> day of <u>April, 2024</u>, before me, the undersigned, a Notary Public, duly commissioned, in and for the county and state aforesaid, came <u>Tom Buysse</u>, <u>President</u> of <u>H & M</u> <u>Petroleum Corporation</u>, a corporation of the State of Colorado, personally known to me to be such officer, and to be the same person who executed as such officer the foregoing instrument of writing in behalf of said corporation, and he duly acknowledged the execution of the same for <u>him</u>self and for said corporation for the uses and purposes therein set forth.

IN WITNESS WHEREOF, I have hereunto set my hand and official seal the day and year last above written.

My commission expires & JANUARY 31,2029

Notary Public

STACEY LYNN PEDERSON & Notary Public-Minnesota ion Expires Jan. 31, 2029 My Commis

			Exhibit "A"						
Graham County, Kansas Attached to Assignment of Oil and Gas Leases: American Energy Resources Corporation, Bessie May Bonita Development, L. P., Fortune Ridge, L. P. and H & M Petroleum Corporation TO The Mitchell T. Lyon Revocable Trust and Crossfire Capital LLC									
Lessor	Lessee	Lease Date	Description	Sec.	Twp.	Rng.	Gross acres	Recording Book/Page	Well Name
Kay E. Weller McDonald and Ramond McDonald, Jr. wife and husband	Thomas Energy, Inc.	7/2/2007	NW/4	4	85	23W	160.00	227/482	Sand Creek #2
Clair Legere and Eleanor Legere, husband and wife	Thomas Energy, Inc.	6/29/2007	E/2 less and except the following described tract of land: Beginning at a point 1,020 feet East of the Southwest Corner (SW/c) of the Southeast Quarter (SE/4) of 5-8-23, thence East 533.3 feet, thence North 533.3 feet, thence West 533.3 feet, thence South 533.3 feet to the point of beginning.	2+ 5	85	23W	313.47	227/480	Sand Creek #1
John V. Riedel and Sandra Sue Riedel, husband and wife	Harris Energies, Inc.	5/20/2008	SE/4	.31	95	24W	160.00	233/507	Betty Thunder #777 Betty Thunder #8 (Pooled location)
Elmer D. Dreiling, a/k/a Elmer Dreiling and Nina Dreiling, husband and wife	Harris Energies, Inc.	5/16/2008	SW/4	32	98	24W	160.00	233/510	Betty Thunder #8 (Pooled location)

.

در.

•